

## Preferential presence in harbours confirms the non-indigenous species status of Ammonia confertitesta (Foraminifera) in the English Channel

Jean-Charles Pavard, Vincent M P Bouchet, Julien Richirt, Apolyne Courleux, Eric Armynot Du Châtelet, Gwendoline Duong, Romain Abraham, Jean-Philippe Pezy, Jean-Claude Dauvin, Laurent Seuront

#### ▶ To cite this version:

Jean-Charles Pavard, Vincent M P Bouchet, Julien Richirt, Apolyne Courleux, Eric Armynot Du Châtelet, et al.. Preferential presence in harbours confirms the non-indigenous species status of Ammonia confertitesta (Foraminifera) in the English Channel. Aquatic Invasions, 2023, 18 (3), pp.351-369. 10.3391/ai.2023.18.3.106635 . hal-04248169

### HAL Id: hal-04248169 https://normandie-univ.hal.science/hal-04248169v1

Submitted on 3 Nov 2023

**HAL** is a multi-disciplinary open access archive for the deposit and dissemination of scientific research documents, whether they are published or not. The documents may come from teaching and research institutions in France or abroad, or from public or private research centers. L'archive ouverte pluridisciplinaire **HAL**, est destinée au dépôt et à la diffusion de documents scientifiques de niveau recherche, publiés ou non, émanant des établissements d'enseignement et de recherche français ou étrangers, des laboratoires publics ou privés.



Distributed under a Creative Commons Attribution 4.0 International License



Research Article

# Preferential presence in harbours confirms the non-indigenous species status of *Ammonia confertitesta* (Foraminifera) in the English Channel

Jean-Charles Pavard<sup>1</sup>, Vincent M.P. Bouchet<sup>1</sup>, Julien Richirt<sup>2</sup>, Apolyne Courleux<sup>1</sup>, Eric Armynot du Châtelet<sup>1</sup>, Gwendoline Duong<sup>1</sup>, Romain Abraham<sup>1</sup>, Jean-Philippe Pezy<sup>3</sup>, Jean-Claude Dauvin<sup>3</sup>, Laurent Seuront<sup>1,4,5</sup>

1 Université de Lille, CNRS, ULCO, IRD, UMR8187, LOG, Laboratoire d'Océanologie et de Géosciences, Station Marine de Wimereux, F-59000 Lille, France

2 X-star, Japan Agency for Marine-Earth Science and Technology (JAMSTEC), 2-15 Natsushima-cho, Yokosuka 237-0061, Japan

3 Normandie Université, UNICAEN, UNIROUEN, Laboratoire Morphodynamique Continentale et Côtière, CNRS UMR 6143 M2C, 24 rue des Tilleuls, 14000 Caen, France

4 Department of Marine Resources and Energy, Tokyo University of Marine Science and Technology, 4-5-Konan, Minato-ku, Tokyo, 108-8477, Japan

5 Department of Zoology and Entomology, Rhodes University, Grahamstown, 6140, South Africa

Corresponding author: Jean-Charles Pavard (jcharles.pavard@gmail.com)



Academic editor: Kevin C.K. Ma Received: 26 January 2023 Accepted: 11 May 2023 Published: 13 September 2023

**Citation:** Pavard J-C, Bouchet VMP, Richirt J, Courleux A, Armynot du Châtelet E, Duong G, Abraham R, Pezy J-P, Dauvin J-C, Seuront L (2023) Preferential presence in harbours confirms the non-indigenous species status of *Ammonia confertitesta* (Foraminifera) in the English Channel. Aquatic Invasions 18(3): 351–369, https:// doi.org/10.3391/ai.2023.18.3.106635

#### Abstract

Though the morphological discrimination of the three pseudo-cryptic Ammonia species, A. aberdoveyensis, A. confertitesta and A. veneta, has been recently established, information on their ecology and habitats are still relatively scarce. This study aims to define distribution patterns of these species at eight sites scattered along the French coasts of the English Channel, over a total of 39 stations. These sites were classified into two habitats, either harbours (heavily modified sites) or less impacted (moderately influenced sites). The use of *IndVal* index (an index based on how a species is statistically specific to a habitat) clearly indicates that A. confertitesta is recorded preferentially in or close to harbours. Considering its non-indigenous species (NIS) status in Europe, we investigated its reported occurrences in Europe in the literature. It almost always showed a proximity to major European harbours. Sometimes, this species occurred relatively far away from these harbours, suggesting a secondary spread. Finally, this work interprets A. confertitesta being a NIS in the eastern English Channel with assumptions of being invasive regarding its dominance over the indigenous species A. aberdoveyensis and A. veneta. Complementary works such as retrospective core studies of fossil faunas are needed to quantitatively assess when and where A. confertitesta was introduced in Europe and potentially started to replace its congenerics A. veneta and A. aberdoveyensis.

**Key words:** benthic foraminifera, *Ammonia* species, exotic species, Northeast Atlantic, International commercial harbours

**Copyright:** © Jean-Charles Pavard et al. This is an open access article distributed under terms of the Creative Commons Attribution License (Attribution 4.0 International – CC BY 4.0).



#### Introduction

Several studies reported the presence of various non-indigenous species (NIS) along the French coasts of the English Channel, mostly in harbours such as Le Havre (review in Pezy et al. 2021), Dunkerque (Brylinski 1981; Gothland et al. 2014; Antajan 2014; Dauvin et al. 2019), Calais (Brylinski et al. 2012) and Caen-Ouistreham (Charles et al. 2018; Faillettaz et al. 2020). Most of these NIS originate from the North Pacific Ocean and were first reported in anthropised areas such as harbours and marinas (Minchin et al. 2013). Worldwide, harbours are acknowledged as one of the main gateways for the introduction of NIS. Specifically, NIS are transported via ballast waters, sediments and hull fouling from commercial shipping (Goulletquer et al. 2002; Oliveira 2007; Minchin et al. 2013). The English Channel noticeably hosts at least 152 NIS belonging to different groups of organisms (Goulletquer et al. 2002; Dewarumez et al. 2011; Pezy et al. 2021) such as ctenophores (Antajan 2014), copepods (Seuront 2005; Brylinski et al. 2012), sea squirts (Dupont et al. 2007), isopods (Raoux et al. 2020), bivalves (Faillettaz et al. 2020; Dauvin et al. 2022), polychaetes and amphipods (Spilmont et al. 2018). To the best of our knowledge, the only NIS foraminifera recorded in the English Channel is Trochammina hadai, Uchio 1962 (Bouchet et al. 2023). The number of exotic foraminifera may be largely underestimated considering the numerous NIS macro-invertebrates recorded in the English Channel so far (see above references). While foraminifera are often overlooked in NIS surveys due to their minute size, they occupy a pivotal position in the benthic food web by linking lower and higher trophic levels (Lipps and Valentine 1970; Nomaki et al. 2008; Haynert et al. 2020). Because NIS proliferation may impact ecosystem functioning (McKinney and Lockwood 1999; Sousa et al. 2011; Mayer-Pinto et al. 2015), it is important to track these inconspicuous invaders.

Ammonia is one of the most common foraminiferal genera in intertidal area and shallow waters of the English Channel coast (Alve 2001; Hart et al. 2020; Richirt et al. 2021). In the English Channel, records of Ammonia species are mostly lumped under the morphogroup Ammonia tepida (Swallow 2000; Armynot du Châtelet et al. 2009, 2018; Francescangeli et al. 2020). Nevertheless, A. tepida actually represents a complex of three pseudo-cryptic species, first discriminated by molecular studies (Hayward et al. 2004), and only recently using morphological criteria (Richirt et al. 2019; Pavard et al. 2021). Among these three species, i.e. A. veneta, Schultze 1854, A. aberdoveyensis Haynes 1973 and A. confertitesta, Zheng 1978 (respectively phylotypes T1, T2 and T6; Hayward et al. 2021), A. confertitesta is regarded as a NIS originating from Asia and introduced in Europe through ballast waters (Hayward et al. 2004; Pawlowski and Holzmann 2008), a hypothesis supported by the remarkable disjunct distribution of Ammonia confertitesta between Europe and Asia (Hayward et al. 2021). The complete absence of Ammonia in the Baltic Sea (Hermelin 1987; Murray 2006) until the first record of A. confertitesta in sediment dated from 2000 (Schweizer et al. 2011) further suggests that this species is a NIS. In Europe, it has been reported in Hanö Bay (Sweden; Bird et al. 2020), the Elbe Estuary (Germany; Francescangeli et al. 2021), Lake Grevelingen (the Netherlands; Richirt et al. 2020), Great Britain coasts of the North Sea, the English Channel, the Celtic Sea and the Irish Sea (Saad and Wade 2016), along the French coasts of the eastern English Channel (Richirt et al. 2021) and further south along the French Atlantic coasts, in the 'Baie de l'Aiguillon' (Bird et al. 2020), in the Gironde Estuary (Pavard et al. in press) and also in the Mediterranean Sea (Camargue; Richirt et al. 2019).



In this context, the objectives of this study are (i) to document the distribution of the three *Ammonia* species along the French coasts of the eastern English Channel, (ii) to compare their distribution between several water bodies and (iii) to further confirm the NIS status of *Ammonia confertitesta* in Europe.

#### Material and methods

#### Sampling sites and stations

A total of 39 stations were sampled at eight sites of transitional environments (*sen-su* McLusky and Elliott 2007) in the eastern English Channel along French coasts (Fig. 1). Five sites were harbours and were considered as water bodies heavily modified by human activities (WFD 2000/60/EC), i.e. Caen-Ouistreham (CO), Le Havre (LH), Calais (CL), Boulogne-sur-Mer (BL) and Dunkerque (DK). The three other sites were considered as less impacted sites moderately influenced by human activities (Nasseh and Texier 2000; Poirier et al. 2006; Caplat et al. 2006), i.e. the Bay of Veys (BV), the Orne River (O) and the Authie Estuary (AE). For all sites, the sampling date and a brief description of each station is reported in Table 1. All stations from harbours were sampled in shallow subtidal environment (maximum depth: 18 m) except for all stations in Boulogne-sur-Mer and the station LH1 in Le Havre that were sampled in intertidal environment. All stations of sites considered as less impacted outside harbours were sampled in intertidal environment.

#### **Environmental parameters**

Environmental parameters were assessed from four replicated sediment cores at each station. Three replicates were dedicated to measurement of Total Organic Carbone (TOC) and one to grain size characterisation. The three replicates for TOC analysis were first frozen, freeze-dried, crushed and pre-acidified. Then, TOC content was determined by high-temperature combustion of dry samples (60 °C, 48 h). Measurements of CO<sub>2</sub> were finally done by thermal conductometry using an elemental analyser (FlashEA, Thermo Electron Corporation). Sediment grain size was obtained by diffraction and diffusion of a monochromatic laser beam on suspended particles (Trentesaux et al. 2001).

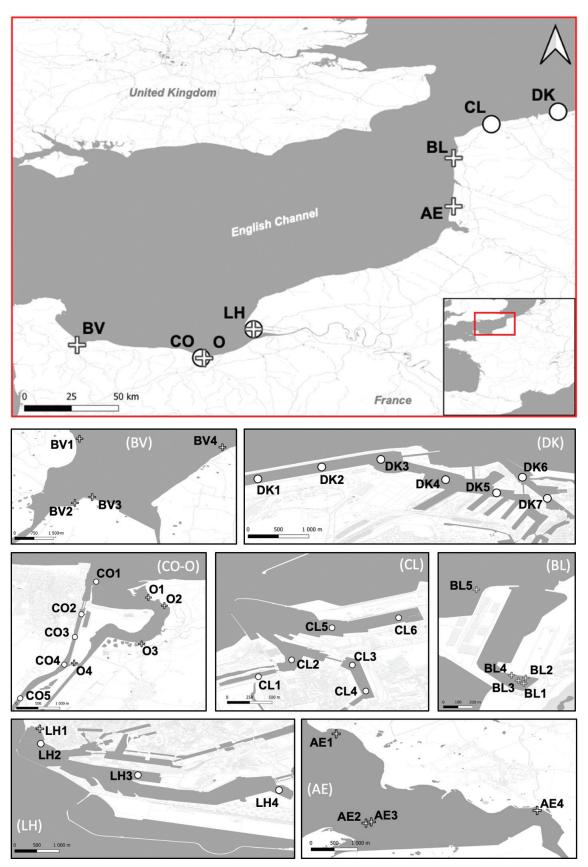
## Foraminiferal sampling, *Ammonia* species identification and descriptors of species assemblages

Foraminiferal community compositions were assessed from three replicate cores, except in Boulogne-sur-Mer where only one replicate was sampled. The surface sediment (0-1 cm) was sampled from three different deployments with a Reineck corer  $(160 \text{ cm}^2)$  for subtidal stations or a handcorer  $(56 \text{ cm}^2)$  for intertidal stations. Sediment samples were preserved in ethanol and Rose Bengal solution (2 g L<sup>-1</sup>). A total of 107 samples from the 39 stations were used for foraminiferal analysis in this study.

In the laboratory, samples were sieved through a  $63\mu$ m-mesh and the fraction >63 $\mu$ m was dried at 50 °C. Foraminifera were then concentrated by flotation using trichloroethylene (density = 1.46). For each sample, at least 300 living (stained) benthic foraminiferal individuals were collected and identified to the species level when possible, for both statistical validity (Fatela and Taborda 2002) and representativity







**Figure 1.** Location of the sampling sites (red outline) and position of the sampling stations (black outline) on French coasts of the English Channel. White crosses and circles respectively represent intertidal and subtidal sites. Names of sites are abbreviated such as BV: Bay of Veys, CO (Caen-Ouistreham harbour) O (Orne estuary), LH (Le Havre harbour), AE (Authie estuary), BL (Boulogne-sur-Mer harbour), CL (Calais harbour), DK (Dunkerque harbour).



Site-Date-Impact level	Station	Coordinates (Latitude, Longitude	Description		
Foram-INDIC project	1		I		
Bay of Veys (BV)	BV1	49°23'35"N, 1°9'27"W	Intertidal, located at the limit of the bay, sandy mud sediment		
09/02/2019	BV2	49°21'33"N, 1°9'36"W	Intertidal, located at the mouth of a river, slightly sandy mud sediment		
Less impacted	BV3	49°21'44"N, 1°9'3"W	Intertidal, located at the mouth of a river, sandy mud sediment		
-	BV4	49°23'19"N, 1°4'55"W	Intertidal, located at the limit of the bay, sandy mud sediment		
Caen-Ouistreham (CO)	CO1	49°17'11"N, 0°14'42"W	Subtidal, located before the sluice and direct link to the sea, sandy mud sediment		
09/10/2019	CO2	49°16'34"N, 0°14'59"W	Subtidal, located after the sluice in the canal, slightly sandy mud sediment		
Harbour	CO3	49°16'8"N, 0°15'6"W	Subtidal, located after the sluice in the canal, slightly sandy mud sediment		
	CO4	49°15'36"N, 0°15'18"W	Subtidal, located after the sluice in the canal, slightly sandy mud sediment		
	CO5	49°14'58"N, 0°16'8"W	Subtidal, located after the sluice in the canal, slightly sandy mud sediment		
Orne River (O)	O1	49°16'53"N, 0°13'43"W	Intertidal, sandy mud sediment		
09/03/2019	O2	49°16'44"N, 0°13'25"W	Intertidal, slightly sandy mud sediment		
Less impacted	O3	49°16'0"N, 0°13'51"W	Intertidal, slightly sandy mud sediment		
X	O4	49°15'38"N, 0°15'7"W	Intertidal, slightly sandy mud sediment		
Le Havre (LH)	LH1	49°29'26"N, 0°5'48"E	Intertidal, in a marina, mud sediment		
09/11/2019	LH2	49°29'9"N, 0°5'49"E	Subtidal, in the industrial part, mud sediment		
Harbour	LH3	49°28'34"N, 0°7'38"E	Subtidal, in the industrial part, mud sediment		
	LH4	49°28'17"N, 0°10'15"E	Subtidal, in the industrial part, mud sediment		
Authie estuary (A)	AE1	50°23'38"N, 1°33'53"E	Intertidal, located in the bay part of the estuary, slightly sandy mud sediment		
10/16/2019	AE2	50°22'1"N, 1°34'25"E	Intertidal, located at the mouth of the estuary, slightly sandy mud sediment		
Less impacted	AE3	50°22'2"N, 1°34'31"E	Intertidal, located at the mouth of the estuary, sandy mud sediment		
1	AE4	50°22'14"N, 1°37'31"E	Intertidal, located in the river of Authie, slightly sandy mud sediment		
Calais (CL)	CL1	50°57'39"N, 1°50'39"E	Subtidal, in a marina separated by a sluice, mud sediment		
10/29/2019	CL2	50°57'48"N, 1°50'58"E	Intertidal, sampled at high tide, located after the sluice with a direct link to the sea, mud sediment		
Harbour	CL3	50°57'45"N, 1°51'33"E	Subtidal, in the industrial basin of the harbour, separated from the sea by a sluice, mud sediment		
	CL4	50°57'31"N, 1°51'40"E	Subtidal, in the industrial basin of the harbour, separated from the sea by a sluice, slightly sandy mud sediment		
	CL5	50°58'7"N, 1°51'21"E	Subtidal, located in the ferries part of the harbour, slightly sandy mud sediment		
	CL6	50°58'12"N, 1°51'59"E	Subtidal, located in the ferries part of the harbour, slightly sandy mud sediment		
Dunkerque (DK)	DK1	51°2'58"N, 2°18'14"E	Subtidal, located in the canal of the main industrial basin, slightly sandy mud sedimen		
09/08/2020	DK2	51°3'8"N, 2°19'8"E	Subtidal, located in the canal of the main industrial basin, slightly sandy mud sedim		
Harbour	DK3	51°3'14"N, 2°19'58"E	Subtidal, located in the canal of the main industrial basin, slightly sandy mud sediment		
	DK4	51°2'57"N, 2°20'53"E	Subtidal, in the main industrial basin, slightly sandy mud sediment		
	DK5	51°2'46"N, 2°21'36"E	Subtidal, in the main industrial basin, slightly sandy mud sediment		
	DK6	51°2'59"N, 2°21'57"E	Subtidal, located in the marina, slightly sandy mud sediment		
	DK7	51°2'41"N, 2°22'18"E	Subtidal, located in the marina, mud sediment		
SURICATES project		1	·		
Boulogne-sur-Mer (BL)	BL1	50°43'3"N, 1°34'32"E	Intertidal, industrial basin of the harbour, muddy sand sediment		
18/03/2019	BL2	50°43'5"N, 1°34'32"E	Intertidal, industrial basin of the harbour, slightly muddy sand sediment		
Harbour	BL3	50°43'4"N, 1°34'30"E	Intertidal, industrial basin of the harbour, muddy sand sediment		
	BL4	50°43'6"N, 1°34'27"E	Intertidal, industrial basin of the harbour, slightly muddy sand sediment		
	BL5	50°43'38"N, 1°34'15"E	Intertidal, outside of the harbour, in front of dike, slightly sandy mud sediment		

#### Table 1. Sites, dates of sampling, anthropogenic impact level, station ID, GPS coordinates and typological description.

of foraminiferal species assemblages (Schönfeld et al. 2012). Among these 300 individuals, Ammonia species were identified morphologically under a stereomicroscope following Pavard et al. (2021). Specifically, Ammonia aberdoveyensis, A. confertitesta and A. veneta were morphologically discriminated following a dichotomous procedure of discrimination based on the pore diameter and the elevation of sutures on the central part of the spiral side (Richirt et al. 2019; Richirt et al. 2021).



For each station, relative abundances (mean  $\pm$  standard deviation) and absolute abundances (ind 50cm<sup>-2</sup>, mean  $\pm$  standard deviation) were calculated (excluding for the site of Boulogne-sur-Mer, where only one sample was taken). Relative abundances were also calculated at the scale of sites (containing several stations). As number of stations sampled was not constant between sites (e.g. four in the Authie Estuary and seven in Dunkerque harbour) and sampling was not done at the same time (e.g. Boulogne-sur-Mer and Dunkerque harbours), relative abundances data were used instead of absolute abundances to have comparable data. Count, normalised and relative abundance data are available as Suppl. materials 1–3.

#### Indicator Value calculation

The Indicator Value index, *IndVal*, allows to determine if a species is indicative of a specific habitat (Dufrêne and Legendre 1997). We applied the calculation of IndVal on the normalised abundance dataset to assess if the three *Ammonia* species investigated here could be typical of stations in harbours or of stations located in less impacted sites outside harbours. IndVal is calculated as:

$$IndVal_{ii} = A_{ii} \times B_{ii} \times 100$$

where IndVal is the Indicator Value (%) of a species *i* at stations of group *j* (i.e. either harbour or less impacted), with  $A_{ij}$  = Nindividuals<sub>ij</sub> /Nindividuals<sub>i</sub>, and  $B_{ij}$  = Nstations<sub>ij</sub> / Nstations<sub>j</sub>.  $A_{ij}$  is a measure of specificity of species *i* where Nindividuals<sub>ij</sub> is the mean number of individuals of species *i* across sites of group *j*. Nindividuals<sub>i</sub> is the sum of mean numbers of individuals of species *i* over all groups.  $B_{ij}$  is a measure of fidelity. Nstations<sub>ij</sub> is the number of stations of *j* group where species *i* is present and Nstations<sub>j</sub> is the total number of stations in that group *j*. Normalised numbers of individuals (for 50 cm<sup>2</sup>) were used to calculate  $A_{ij}$ . The IndVal index calculation (iterations: n = 999; package *labdsv* 2.0-1, Roberts and Roberts 2016) was performed using the software R 4.2-1 (R Core Team, 2022).

# Investigation of occurrences of *A. confertitesta* next to international commercial harbours in Europe

To investigate the causal link between the presence of commercial harbours and the occurrence of *Ammonia confertitesta*, we compiled datasets on its distribution from this study and from previously published distribution of this species in Europe (Holzmann 2000; Langer and Leppig 2000; Hayward et al. 2004; Ertan et al. 2004; Schweizer et al. 2011; Saad and Wade 2016; Chronopoulou et al. 2019; Richirt et al. 2019, 2021; Bird et al. 2020; Francescangeli et al. 2021). We also indicated the distance between the species occurrences and close commercial harbours and their equivalent volume of tonnage of freight (Suppl. material 4).

#### Results

#### **Environmental parameters**

Total Organic Carbon values ranged from  $0.81 \pm 0.09\%$  (BV3) to  $10.69 \pm 0.40\%$  (D1; Table 2). Stations in the Bay of Veys exhibited the lowest values of TOC and ranged between  $0.81 \pm 0.09\%$  (BV3) and  $0.79 \pm 0.04\%$  (BV2). Conversely, stations in Dunkerque showed the highest TOC values, ranging from  $1.45 \pm 0.18\%$  (DK4) to  $10.69 \pm 0.40\%$  (DK1). On average, TOC values were higher in



Site	Station	TOC (%)	Silt (%)	Sand (%)
Dunkerque	DK1	$10.69\pm0.40$	90.0	9.8
	DK2	4.16 ± 1.15	84.3	15.6
	DK3	$4.06 \pm 0.05$	89.5	10.4
,	DK4	3.38 ± 0.42	88.8	11.1
,	DK5	$3.40 \pm 0.10$	85.3	14.6
	DK6	3.79 ± 0.09	95.0	4.7
	DK7	$4.21 \pm 0.08$	94.1	5.8
	Mean	4.81 ± 2.61	89.6±4	10.3 ± 4.1
Calais	CL1	3.70 ± 0.04	95.7	4.1
	CL2	$4.22 \pm 0.57$	95.3	4.6
,	CL3	3.85 ± 0.16	95.9	3.9
	CL4	$2.32 \pm 0.27$	84.0	15.9
	CL5	$1.47 \pm 0.16$	78.7	21.1
	CL6	$1.07 \pm 0.22$	84.5	14.1
	Mean	2.77 ± 1.33	89 ± 7.5	$10.6 \pm 7.4$
Boulogne-sur-Mer	BL1	1.4	33.4	66.4
	BL2	2.4	19.8	80.1
	BL3	2.2	32.6	67.2
	BL4	1.8	18.6	81.3
,	BL5	1.9	85.9	13.8
,	Mean	1.9 ± 0.4	38.1 ± 27.6	61.8 ± 27.7
Authie	AE1	$1.19 \pm 0.35$	81.6	18.3
,	AE2	$1.61 \pm 1.61$	75.4	24.4
	AE3	$1.1 \pm 0.21$	64.9	34.9
	AE4	$1.88 \pm 0.29$	82.6	16.6
	Mean	$1.44 \pm 0.37$	76.1 ± 8.2	23.5 ± 8.3
Le Havre	LH1	$3.18 \pm 0.07$	94.4	5.2
,	LH2	$2.1 \pm 0.14$	93.6	6.2
,	LH3	2.6 ± 0.03	95.6	4.1
,	LH4	$2.96 \pm 0.14$	95.2	4.2
,	Mean	1.16 ± 0.2	94.7 ± 0.9	4.9 ± 1
Orne	O1	$1.57 \pm 0.1$	73.6	26.2
	O2	$1.36 \pm 0.15$	77.6	22.1
	O3	$2.27\pm0.08$	88.2	11.7
	O4	$2.54\pm0.15$	89.6	10.3
	Mean	1.93 ± 0.56	82.3 ± 7.9	17.6±7.8
Caen-Ouistreham	CO1	0.83 ± 0.36	63.4	36.2
	CO2	3.03 ± 0.23	91.4	8.5
	CO3	$1.95 \pm 0.91$	84.1	15.8
	CO4	$1.87 \pm 0.21$	82.4	17.4
	CO5	3.83 ± 0.2	78.4	21.6
	Mean	2.30 ± 1.16	79.9 ± 10.4	19.9 ± 10.3
Bay of Veys	BV1	0.93 ± 0.02	72.9	26.9
	BV2	$1.84\pm0.09$	84.0	15.9
	BV3	$0.81 \pm 0.09$	61.4	38.4
	BV4	$1.43 \pm 0.46$	52.9	46.9
	Mean	$1.25 \pm 0.48$	67.8 ± 13.5	32 ± 13.5

**Table 2.** TOC content (%), proportions of silt and sand in sediment (%) in all sampled stations.Mean  $\pm$  sd values by sites for each parameter are italicised.



Dunkerque, Calais, Boulogne-sur-Mer and Le Havre harbours, indicating an enrichment in organic matter (Table 2). It is more contrasted in Caen-Ouistreham harbour where only two stations over six showed values of TOC > 2.0%. In these harbours, the poorest stations in TOC were CO1, CL5 and CL6, all situated at the most opened parts (seaward). Symmetrically, highest concentrations were measured in the most enclosed parts of the harbours, most of the time separated from the open sea by a sluice (e.g. DK1, CL3 and CO5). Sediment samples from harbour sites (i.e. Dunkerque, Calais, Le Havre) generally had a smaller grain size than samples in less impacted ones (Authie, Orne, Bay of Veys; Table 2). Silt content in Dunkerque harbour ranged from 84.3% (DK2) to 95.0 (DK7) and from 93.6% (LH2) to 95.6% (LH3) in Le Havre harbour. Conversely, stations of the Bay of Veys, the Orne and the Authie estuaries exhibited in general a higher sand content, often reaching from 20% to more than 40% in BV4 for example (Table 2). It is more contrasted in stations more exposed to open sea (i.e. CO1 and CL5) which are less muddy than other stations from their sampling sites. Finally, highest content in sand were measured in the Boulogne-sur-Mer harbour with values ranging from 66.4% to 81.3% except for the most external station BL5, which showed a substantially lower value (13.8%).

#### Distribution of Ammonia species and specific habitat associated

Among Ammonia species, A. aberdoveyensis dominated in less impacted sites (Fig. 2A), especially in both the Bay of Veys (56.2  $\pm$  27.9%) and the Orne Estuary  $(68.7 \pm 12.0\%)$ . In contrast, A. confertitesta dominated Ammonia assemblages in almost all harbours, especially in Le Havre and Caen-Ouistreham where it dominated all stations (Fig. 2). It was more contrasted in Dunkerque, where only three out of seven stations were dominated by A. confertitesta (i.e. DK3, DK4, DK5) and A. aberdoveyensis dominated elsewhere (Fig. 2B). Only few Ammonia individuals were found in DK6 and DK7, and as such those results should be considered with caution (i.e. < 20 individuals per sample; Suppl. material 1). Ammonia veneta was barely found in harbours, with relative abundances ranging from  $1.4 \pm 2.4\%$  in Dunkerque to  $9.4 \pm 13.7\%$  in Caen-Ouistreham but showed greater proportions in the less impacted sites of the Bay of Veys (28.5  $\pm$  36.2%) and the Orne Estuary  $(27.5 \pm 11.6\%)$ . No Ammonia individuals were found in the Authie Estuary. Finally, over the 35 stations of sites investigated where Ammonia was present, only four stations (i.e. 11.4%) did not contain any *Ammonia* individuals, three (8.6%) contained only one of the three species, two species co-occurred in four stations (11.4%) and the three Ammonia species co-occurred in 24 stations (68.6%).

Only *A. confertitesta* in harbours (i.e. highly impacted habitats) showed *IndVal* value greater than 60.0% (86.6%, p < 0.001; Table 3). Concerning the other two species, none of the *IndVal* values were significant for any habitat.

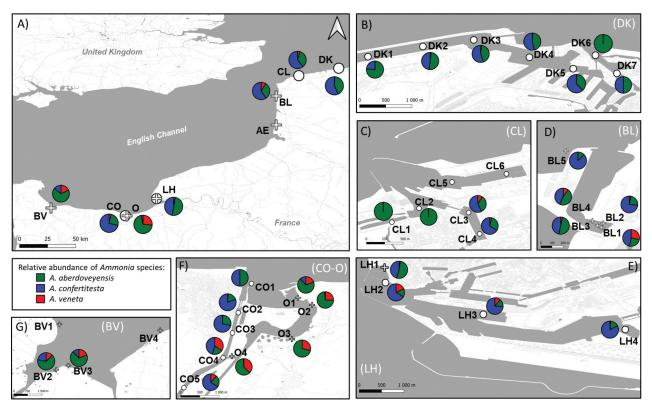
#### Discussion

# Co-occurrences and distribution of the three *Ammonia* species in French transitional waters of the English Channel

In the present work, living individuals of the three *Ammonia* species were present at all sites, except in the Authie Estuary. More specifically, the three species of *Ammonia* co-occurred in most stations. These results are sharply contrasting with molecular studies that found at most one or two *Ammonia* species co-occurring in a same station (Hayward et al. 2004; Saad and Wade 2016; Bird et al. 2020; Richirt et al. 2021). The three *Ammonia* species were recorded occurring together once at



Aquatic Invasions NIS foraminifera Ammonia confertitesta thrives in harbours



**Figure 2.** Maps representing pie charts of proportions of *Ammonia veneta* (red), *Ammonia aberdoveyensis* (green) and *Ammonia confertitesta* (blue) in: **A** sampled sites **B** Dunkerque harbour (DK) **C** Calais harbour (CL) **D** Boulogne-sur-Mer harbour (BL) **E** Le Havre harbour (LH) **F** Caen-Ouistreham harbour (CO) and Orne river (O) and **G** Bay of Veys (BV). AE: Authie estuary. White crosses represent sites and stations sampled in intertidal environments. White circles represent those which were sampled in subtidal environments.

Species	IndVal for less impacted habitat (%)	IndVal for harbour habitat (%)	p-value	Habitat Indicator
A. veneta	31.3	26.2	0.99	None
A. aberdoveyensis	20.7	56.5	0.13	None
A. confertitesta	1.1	86.6	0.001*	Harbours

Table 3. IndVal values for each species for less impacted and harbour habitats with the corresponding p-value and the preferential habitat.

Ouistreham (Richirt et al. 2021). Noticeably, when A. confertitesta occurred, it barely co-occurred with other Ammonia species (five out of 29 locations; Bird et al. 2020), which sharply contrasts with our observations. These differences may be related to differences in the method of species identification, i.e. molecular and morphometrical (Scanning Electron Microscope, SEM) vs. morphological (stereomicroscope). Indeed, single cell molecular identification is often based on few individuals, conversely to morphological methods that allow to identify a much larger number of individuals, i.e. tens to thousands. Moreover, the stereomicroscope method, compared to the SEM one, is faster to identify Ammonia spp. individuals and then, could more quickly generate data. In the context of globalisation, where worldwide exchanges increase and ecosystems are rapidly altered, the investigation of more sites and more individuals quickly allows to build distribution maps way easier (i.e. cheaper and less-time consuming) to respectively track NIS and potential global changes associated to anthropogenic impact. However, note that if the proportion of Ammonia species in an assemblage is represented by low count data (i.e. 0 to 20 individuals), the user should be aware of the inherent error rate of



the morphological method (Pavard et al. 2021). Therefore, results for DK1, DK6, DK7, CL1, CL2, CL5, CL6, BL5 and BV2 should be taken with caution.

The distribution pattern of *A. veneta*, which is present at almost all sites over the French coasts of the eastern part of the English Channel, is congruent with its cosmopolitan distribution characteristic (Holzmann and Pawlowski 2000; Hayward et al. 2021). It should nevertheless be stressed that this species was generally present in low abundances and proportions compared to others *Ammonia* species, with the exception of the intertidal stations in both the Orne River and the Bay of Veys. This intertidal preference is consistent with previous observations reporting this species in intertidal ecosystems both in mud and muddy sand soft-sediments (Saad and Wade 2016).

To date, *A. aberdoveyensis* has only been encountered in the North Atlantic and the Mediterranean Sea (see review in Hayward et al. 2021). In the present study, *A. aberdoveyensis* was the major species in the less impacted habitats of the Orne Estuary and the Bay of Veys, but also in a few stations in harbours (DK1, DK2, DK6, CL1, CL2 and LH1). Results in DK6, CL1 and CL2 should, however, be taken with care as this species was represented by only one individual at each of those stations and could be the result of events of passive transport, i.e. wave action and turbulence (Alve 1999). This species was also observed at some subtidal stations, such as in a core sampled at 34 m depth in the Grevelingen lake (Richirt et al. 2020). However, Bird et al. (2020) described *A. aberdoveyensis* as a species restricted to intertidal environment. In the harbour of Le Havre, while it is dominant in the intertidal stations in the international shipping area, suggesting that the species can dwell in both intertidal and subtidal zones.

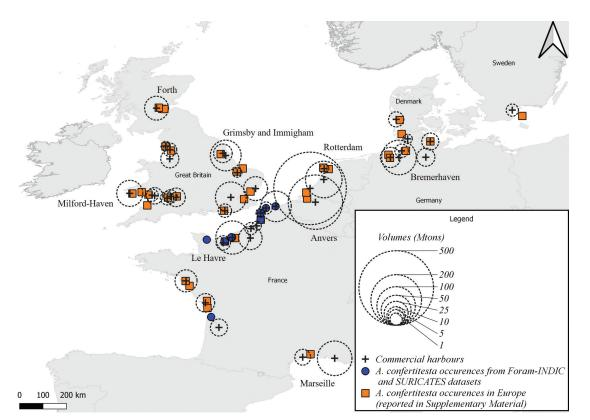
Ammonia confertitesta is known to have a disjunct geographical distribution between Asia and Europe (Hayward et al. 2004, 2021). In this study, it was the dominant Ammonia species in the subtidal studied harbours. It was only present at low abundances in the intertidal stations of the Bay of Veys and in the Orne Estuary (O1) but with high abundances in all stations of Boulogne-sur-Mer and in the sole intertidal station of Le Havre harbour (LH1). This observation contrasts with previous studies that considered A. confertitesta as an intertidal species (Saad and Wade 2016; Bird et al. 2020), but is consistent with observations of this species from both subtidal and intertidal brackish waters (Bird et al. 2020; Holzmann 2000; Pavard et al. in press; Saad and Wade 2016; Schweizer et al. 2011) to marine subtidal waters (Petersen et al. 2016; Bird et al. 2020; Richirt et al. 2020), confirming the statement of the species being an euryhaline species (Bird et al. 2020; Hayward et al. 2021). This tolerance to a large spectrum of salinity may offer an advantage to colonise different sites as shown in this study. Considering that A. confertitesta is a NIS that may have the potential to become invasive species and replace its congeneric (see Richirt et al. 2022; Pavard et al. in press and the discussion below), A. aberdoveyensis could have found a refuge higher on shores or in the inner part of an estuary, such as in the Orne Estuary, where A. confertitesta is not established yet or do not favour these kinds of environments (Richirt et al. 2021). A similar pattern was previously reported in the Brancaster Staithe high marsh (England; Richirt et al. 2021), in the Verse Meer (The Netherlands; Richirt et al. 2021) and in the Gironde Estuary (France; Pavard et al. in press) where A. aberdoveyensis was the main Ammonia species in higher parts of these systems instead of A. confertitesta, which was more abundant in lower parts. In the Elbe Estuary, A. confertitesta was reported as the dominant foraminiferal species in living assemblages, though it co-occurred with A. veneta instead of A. aberdoveyensis, which was only present in dead assemblages (Francescangeli et al. 2021). In the



same study, the authors showed that *A. confertitesta* replaced the species *Elphidium selseyense*, in the living assemblages over the last 40 years. This could demonstrate the ability of *A. confertitesta* to replace other species at a decadal scale.

# Presence of *A. confertitesta* close to commercial harbours: is it just a coincidence?

The latest observations of A. confertitesta in Europe tend to confirm that it is a NIS (reported in Suppl. material 4). Its distribution pattern and its dominance over its congeneric species in international commercial harbours compared to less impacted sites highly suggests that harbours may constitute the main gateway of the introduction of this species in Europe, as previously suggested by Pawlowski and Holzmann (2008). Conversely, in Asia, A. confertitesta preferably occurs in natural sites in Japan (e.g. the Ramsar site of Lake Nakaumi, Toyofuku et al. 2005) and in highly anthropised site in China (e.g. Quingdao Bay, Hayward et al. 2021). Specifically, A. confertitesta was the major Ammonia species in Le Havre, Dunkerque, Calais and Caen-Ouistreham harbours, which are respectively 1st, 3rd, 4th and 13th French harbours in terms of tonnage of freight in 2019 (https://www.statistiques. developpement-durable.gouv.fr/publicationweb/326?type, https://www.caen.port. fr/le-port-de-caen-1.html) and exhibit an intense international worldwide trade. In addition, most observations of this species in France (Fig. 3, Suppl. material 4), i.e. in the Authie Estuary, the Seine Estuary, the Bay of Aiguillon (Richirt et al. 2021), the Gironde Estuary (Pavard et al. in press) and the Rhone delta (Richirt et al. 2019) were made no more than 35 km away from the international harbours of HAROPA Port, La Rochelle, Bordeaux or Marseille harbours. Likewise, in Great Britain, most



**Figure 3.** Map showing occurrences of *Ammonia confertitesta* in Europe (blue dots: morphological identification; orange squares: molecular identification) and nearest commercial harbours (black crosses) from occurrences. Black circles represent freight of each harbour (in Millions of tons).

observations of this species (Saad and Wade 2016; Bird et al. 2020; Richirt et al. 2021) were in the vicinity of international commercial harbours (Fig. 3). At the continental scale, from the Netherlands to Germany, Denmark or even Sweden, the distribution of *A. confertitesta* is geographically associated with harbours, which supports its NIS status in Europe. The species has likely been introduced through ballast waters or via hull fouling as already shown for other species of benthic fora-minifera (Deldicq 2019; McGann et al. 2019; Bouchet et al. 2023).

Noticeably, some smaller harbours (lower freight tonnage, i.e. Boulogne-sur-Mer, Le Tréport in France, Den Helder in The Netherlands, Husum in Germany, Ahus in Sweden) and/or A. confertitesta occurrences are located rather far from international commercial harbours. These smaller harbours are part of national to regional trade networks and are often connected to international harbours through shipping or smaller boats. The hypothesis of a secondary spread of a NIS (i.e. from international to national/regional harbours) has been well studied (Simkanin et al. 2009; Mineur et al. 2010; Zabin 2014; Costello et al. 2022) and could explain the occurrences of A. confertitesta relatively far from harbours dedicated to international trade. Over time, A. confertitesta could then have spread further from its arrival point following this hypothesis of a secondary spread. In this context, the restricted occurrence of A. confertitesta at the mouth of the Orne River (O) may been surprising given its vicinity next to the Caen-Ouistreham harbour (CO). These observations may, however, correspond to several scenarios. First, this could reflect the ongoing invasion of this species in the Orne River. Another hypothesis relates to the ability of the species to disperse according to both anthropogenic and natural structures of sites (i.e. topography and/or artificial dams). Specifically, stations from these two sites are separated by a sluice which could limit their connectivity. It is also the case in the Grevelingen lake where it is separated from the sea by a sluice (e.g Richirt et al. 2020). Moreover, the tortuosity of the estuary compared to the canal could add another obstacle to the spread of A. confertitesta.

Finally, large proportions of A. confertitesta in stations (up to 87.5%) among autochthonous Ammonia species in assemblages clearly question its invasiveness ability. In the Grevelingen lake, the recent analysis of a sediment core covering the period 1972-2012 indicated that A. confertitesta was recorded from 1986 onwards and was progressively replacing its two congeneric A. veneta and especially A. aberdoveyensis over time (Richirt et al. 2022). In addition, a monthly sampling survey sampling along a transect of the Gironde Estuary has demonstrated the dominance of A. confertitesta among congeneric species over both time and space (Pavard et al. in press), further confirming the hypothesis of its invasiveness. As done for other foraminiferal NIS (McGann et al. 2012; Deldicq 2019; Richirt et al. 2022), the sampling of long sediment cores in sampled sites of this study would allow us to determine when A. confertitesta appeared in species assemblages and eventually when it outcompeted indigenous congeneric species in stations where it was the dominant species. Nonetheless, it would be relatively difficult to sample long-cores in some dynamic systems such as estuaries (e.g. Orne). Finally, a regular monitoring of sampled sites of this study should be done to see if A. confertitesta outcompetes its congenerics over space and time and track its possible ongoing invasion, notably in the less impacted sites, outside harbours.

#### Conclusion

Thanks to recent identification method only relying on their morphology, this study documents the distribution pattern of three NE Atlantic *Ammonia* species (i.e. *A. veneta*, *A. aberdoveyensis* and *A. confertitesta*) in different sites of the English



Channel French coastline. Either considered as poorly (moderately influenced estuaries) or highly (international commercial harbours) impacted by anthropogenic activities, each site was individually investigated through several sampling stations to characterise the Ammonia distribution patterns at smaller spatial scale. Our results show that conversely to previous studies, the three Ammonia species were co-occurring in most cases (24 on 35 stations). The distribution pattern of A. confertitesta clearly shows its occurrence and higher relative abundances in, or relatively close to, international commercial harbours (e.g. Le Havre or Dunkerque), corroborating previous studies reporting the species in the same zones and confirming its NIS status in Europe. We hypothesise that its presence further away in smaller harbours (e.g. Boulogne-sur-Mer) is the consequence of a secondary spread due to national or regional trades. Moreover, the dominance of A. confer*titesta* over its two congeneric species in several stations of this study argues for its invasive potential. Retrospective studies investigating sediment cores could be conducted to determine the introduction date of this species and to better understand the dynamic of the shift in the community composition over time.

#### **Funding declaration**

The Foram-INDIC project received financial support from the "Agence de l'Eau Artois Picardie" and the "Agence de l'Eau Seine Normandie" (Grants No. 58183 and No. 1082222, 2019, respectively).

#### **Authors contribution**

Research conceptualization: J.-C. Pavard, L. Seuront and V.M.P. Bouchet. Sampling design and methodology: V.M.P. Bouchet, J.-C. Pavard, J.-C. Dauvin and J.-P. Pezy. Investigation and data collection: J.-C. Pavard, A. Courleux, E. Armynot du Châtelet, G. Duong and R. Abraham. Data analyses and interpretation: J.-C. Pavard, V.M.P Bouchet, J. Richirt and L. Seuront. Funding provision: V.M.P. Bouchet and E. Armynot du Châtelet. Writing - original draft: J.-C. Pavard, V.M.P Bouchet, J. Richirt and L. Seuront. Writing – review and editing: all co-authors.

#### Acknowledgments

Christophe Routtier and Noël Filiattre, the crew of the Oceanographic Vessel Sepia II, are acknowledged for their help during sampling. This research was funded by the Agence de l'Eau Artois-Picardie and the Agence de l'Eau Seine-Normandie (Project Foram-INDIC). The Boulogne sur Mer sampling samples are part of the SURICATES project which received fundings from the Interreg North-West Europe program (www.nweurope.eu/suricates/). J.-C. Pavard received a PhD fellowhip received funding supports from the Agence de l'Eau Artois-Picardie and the University of Lille. The Cushman Foundation for Foraminiferal Research (the Joseph A. Cushman Award for Student Travel) provided financial support to J.-C. Pavard to present this work at the International Symposium on Foraminifera in Perugia in June 2023. The authors are thankful to the anonymous reviewer and to the editor Kevin Ma for their suggestions.

#### References

Alve E (1999) Colonization of new habitats by benthic foraminifera: a review. Earth-Science Reviews 46: 167–185. https://doi.org/10.1016/S0012-8252(99)00016-1



Alve E (2001) Temporal variability in vertical distributions of live(stained) intertidal foraminifera, Southern England. The Journal of Foraminiferal Research 31: 12–24. https://doi.org/10.2113/0310012

- Antajan E (2014) The invasive ctenophore *Mnemiopsis leidyi* A. Agassiz, 1865 along the English Channel and the North Sea French coasts: another introduction pathway in northern European waters? Aquatic Invasions 9:167–173. https://doi.org/10.3391/ai.2014.9.2.05
- Armynot du Châtelet É, Bout-Roumazeilles V, Riboulleau A, Trentesaux A (2009) Sediment (grain size and clay mineralogy) and organic matter quality control on living benthic foraminifera. Revue de Micropaléontologie 52: 75–84. https://doi.org/10.1016/j.revmic.2008.10.002
- Armynot du Châtelet E, Francescangeli F, Bouchet VMP, Frontalini F (2018) Benthic foraminifera in transitional environments in the English Channel and the southern North Sea: A proxy for regional-scale environmental and paleo-environmental characterisations. Marine Environmental Research 137: 37–48. https://doi.org/10.1016/j.marenvres.2018.02.021
- Bird C, Schweizer M, Roberts A, Austin WE, Knudsen KL, Evans K M, Filipsson HL, Sayer MDJ, Geslin E, Darling KF (2020) The genetic diversity, morphology, biogeography, and taxonomic designations of *Ammonia* (Foraminifera) in the Northeast Atlantic. Marine Micropaleontology 155: 101726. https://doi.org/10.1016/j.marmicro.2019.02.001
- Bouchet, VMP, Pavard J-C, Holzmann M, McGann M, Armynot du Châtelet E, Courleux A, Pezy J-P, Dauvin J-C, Seuront L (2023) The invasive Asian benthic foraminifera *Trochammina hadai* Uchio, 1962: identification of a new local in Normandy (France) and a discussion on its putative introduction pathways. Aquatic Invasions 18(1): 23–38. https://doi.org/10.3391/ ai.2023.18.1.103512
- Brylinski JM (1981) Report on the presence of Acartia tonsa Dana (Copepoda) in the harbour of Dunkirk (France) and its geographical distribution in Europe. Journal of Plankton Research 3: 255–260. https://doi.org/10.1093/plankt/3.2.255
- Brylinski J-M, Antajan E, Raud T, Vincent D (2012) First record of the Asian copepod *Pseudodiaptomus marinus* Sato, 1913 (Copepoda: Calanoida: Pseudodiaptomidae) in the southern bight of the North Sea along the coast of France. Aquatic Invasions 7: 577–584. https://doi.org/10.3391/ai.2012.7.4.014
- Caplat C, Lelievre C, Barillier D, Texier H (2006) An inventory of sediment pollutions in a french harbor: comparison to a nonpolluted local area identified in bay of Seine. Journal of Coastal Research 223: 692–700. https://doi.org/10.2112/03-0131.1
- Charles M, Faillettaz R, Desroy N, Fournier J, Costil K (2018) Distribution, associated species and extent of biofouling "reefs" formed by the alien species *Ficopomatus enigmaticus* (Annelida, Polychaeta) in marinas. Estuarine, Coastal and Shelf Science 212: 164–175. https://doi.org/10.1016/j.ecss.2018.07.007
- Chronopoulou P-M, Salonen I, Bird C, Reichart GJ, Koho KA (2019) Metabarcoding Insights Into the Trophic Behavior and Identity of Intertidal Benthic Foraminifera. Front Microbiol 10: 1169. https://doi.org/10.3389/fmicb.2019.01169
- Core R (2022) TEAM, 2017. R: A language and environment for statistical computing. R Foundation for Statistical Computing, Vienna, Austria. https://www.r-project.org
- Costello KE, Lynch SA, McAllen R, O'Riordan RM, Culloty SC (2022) Assessing the potential for invasive species introductions and secondary spread using vessel movements in maritime ports. Marine Pollution Bulletin 177: 113496. https://doi.org/10.1016/j.marpolbul.2022.113496
- Dauvin J-C, Gofas S, Raoux A, Bouchet V, Pavard J-C, & Pezy J-P (2022) The American protobranch bivalve *Yoldia limatula* (Say, 1831) in European waters. BioInvasions Records 11(2): 473–481. https://doi.org/10.3391/bir.2022.11.2.20
- Dauvin J-C, Pezy J-P, Baffreau A (2019) The English Channel: Becoming like the Seas Around Japan. In: Komatsu T, Ceccaldi H-J, Yoshida J, et al. (Eds) Oceanography Challenges to Future Earth. Springer International Publishing, Cham, 105–120. https://doi.org/10.1007/978-3-030-00138-4\_9
- Deldicq N (2019) History of the introduction of a species resembling the benthic foraminifera *Nonionella stella* in the Oslofjord (Norway): morphological, molecular and paleo-ecological evidences. Aquatic Invasions 14: 182–205. https://doi.org/10.3391/ai.2019.14.2.03

- Dewarumez J-M, Gevaert F, Massé C, Foveau A, Desroy N, Grulois D (2011) Les espèces marines animales et végétales introduites dans le bassin Artois-Picardie.
- Dufrêne M, Legendre P (1997) Species assemblages and indicator species: the need for a flexible asymmetrical approach. Ecological monographs 67: 345–366. https://doi.org/10.2307/2963459
- Dupont L, Viard F, David P, Bishop JDD (2007) Combined effects of bottlenecks and selfing in populations of *Corella eumyota*, a recently introduced sea squirt in the English Channel: Selfing in an introduced ascidian. Diversity and Distributions 13: 808–817. https://doi.org/10.1111/j.1472-4642.2007.00405.x
- Ertan KT, Hemleben V, Hemleben C (2004) Molecular evolution of some selected benthic foraminifera as inferred from sequences of the small subunit ribosomal DNA. Marine Micropaleontology 53: 367–388. https://doi.org/10.1016/j.marmicro.2004.08.001
- Faillettaz R, Roger C, Mathieu M, Robin J, Costil K (2020) Establishment and population features of the non-native Atlantic rangia, *Rangia cuneata* (Mollusca: Bivalvia), in northwestern France. Aquatic Invasions 15: 367–381. https://doi.org/10.3391/ai.2020.15.3.02
- Fatela F, Taborda R (2002) Confidence limits of species proportions in microfossil assemblages. Marine Micropaleontology 45(2): 169–174. https://doi.org/10.1016/S0377-8398(02)00021-X
- Francescangeli F, Milker Y, Bunzel D, Thomas H, Norbisrath M, Schönfeld J, Schmiedl G (2021) Recent benthic foraminiferal distribution in the Elbe Estuary (North Sea, Germany): A response to environmental stressors. Estuarine, Coastal and Shelf Science 251: 107198. https://doi. org/10.1016/j.ecss.2021.107198
- Francescangeli F, Quijada M, Armynot du Châtelet E, Frontalini F, Trentesaux A, Billon G, Bouchet VMP (2020) Multidisciplinary study to monitor consequences of pollution on intertidal benthic ecosystems (Hauts de France, English Channel, France): Comparison with natural areas. Marine Environmental Research 160: 105034. https://doi.org/10.1016/j.marenvres.2020.105034
- Gothland M, Dauvin JC, Denis L, Dufossé F, Jobert S, Ovaert J, Tous Rius A, Spilmont N (2014) Biological traits explain the distribution and colonisation ability of the invasive shore crab *Hemigrapsus takanoi*. Estuarine, Coastal and Shelf Science 142: 41–49. https://doi.org/10.1016/j. ecss.2014.03.012
- Goulletquer P, Bachelet G, Sauriau PG, Noel P (2002) Open Atlantic Coast of Europe A Century of Introduced Species into French Waters. In: Leppäkoski E, Gollasch S, Olenin S (Eds) Invasive Aquatic Species of Europe. Distribution, Impacts and Management. Springer Netherlands, Dordrecht, 276–290. https://doi.org/10.1007/978-94-015-9956-6\_30
- Hart MB, Molina GS, Smart CW (2020) Estuarine foraminifera from South West England: impact of metal pollution in a mining heritage area. Journal of Sedimentary Environments 5: 1–16. https://doi.org/10.1007/s43217-020-00006-7
- Haynert K, Gluderer F, Pollierer MM, Scheu S, Wehrmann A (2020) Food spectrum and habitat-specific diets of benthic Foraminifera from the Wadden Sea–A fatty acid biomarker approach. Frontiers in Marine Science 7: 510288. https://doi.org/10.3389/fmars.2020.510288
- Haynes JR (1973) Cardigan Bay recent foraminifera (cruises of the RV Antur, 1962–1964) Bulletin of the British Museum (Natural History) Zoology, Supplement 4: 1–245. https://doi. org/10.5962/p.312693
- Hayward BW, Holzmann M, Grenfell HR, Pawlowski J, Triggs CM (2004) Morphological distinction of molecular types in *Ammonia* – towards a taxonomic revision of the world's most commonly misidentified foraminifera. Marine Micropaleontology 50: 237–271. https://doi.org/10.1016/ S0377-8398(03)00074-4
- Hayward BW, Holzmann M, Pawlowski J, Parker JH, Kaushik T, Toyofuku MS, Tsuchiya M (2021) Molecular and morphological taxonomy of living *Ammonia* and related taxa (Foraminifera) and their biogeography. Micropaleontology 67: 109–313. https://doi.org/10.47894/mpal.67.3.01
- Hermelin JOR (1987) Distribution of Holocene benthic foraminifera in the Baltic Sea. The Journal of Foraminiferal Research 17: 62–73. https://doi.org/10.2113/gsjfr.17.1.62
- Holzmann M (2000) Species Concept in Foraminifera: *Ammonia* as a Case Study. Micropaleontology 46: 21–37.



- Holzmann M, Pawlowski J (2000) Taxonomic relationships in the genus *Ammonia* (Foraminifera) based on ribosomal DNA sequences. Journal of Micropalaeontology 19: 85–95. https://doi.org/10.1144/jm.19.1.85
- Langer MR, Leppig U (2000) Molecular phylogenetic status of Ammonia catesbyana (d'Orbigny, 1839), an intertidal foraminifer from the North Sea. Neues Jahrbuch für Geologie und Paläontologie-Monatshefte 2000: 545–556. https://doi.org/10.1127/njgpm/2000/2000/545
- Lipps JH, Valentine JW (1970) The role of Foraminifera in the trophic structure of marine communities. Lethaia 3: 279–286. https://doi.org/10.1111/j.1502-3931.1970.tb01271.x
- Mayer-Pinto M, Johnston EL, Hutchings PA, Marzinelli EM, Ahyong ST, Birch G, Booth DJ, Creese RG, Doblin MA, Figueira W, Gribben PE, Pritchard T, Roughan M, Steinberg PD, Hedge LH (2015)
  Sydney Harbour: a review of anthropogenic impacts on the biodiversity and ecosystem function of one of the world. Marine and Freshwater Research 66: 1088. https://doi.org/10.1071/MF15157
- McGann M, Grossman EE, Takesue RK, Penttila D, Walsh JP, Corbett R (2012) Arrival and Expansion of the Invasive Foraminifera *Trochammina hadai* Uchio in Padilla Bay, Washington. Northwest Science 86: 9–26. https://doi.org/10.3955/046.086.0102
- McGann M, Ruiz GM, Hines AH, Smith G (2019) A ship's ballasting history as an indicator of foraminiferal invasion potential an example from Prince William Sound, Alaska, Usa. Journal of Foraminiferal Research 49: 434–455. https://doi.org/10.2113/gsjfr.49.4.434
- McKinney ML, Lockwood JL (1999) Biotic homogenization: a few winners replacing many losers in the next mass extinction. Trends in Ecology & Evolution 14: 450–453. https://doi.org/10.1016/ S0169-5347(99)01679-1
- McLusky DS, Elliott M (2007) Transitional waters: A new approach, semantics or just muddying the waters? Estuarine, Coastal and Shelf Science 71: 359–363. https://doi.org/10.1016/j.ecss.2006.08.025
- Minchin D, Cook E, Clark P (2013) Alien species in British brackish and marine waters. Aquatic Invasions 8: 3–19. https://doi.org/10.3391/ai.2013.8.1.02
- Mineur F, Davies AJ, Maggs CA, Verlaque M, Johnson MP (2010) Fronts, jumps and secondary introductions suggested as different invasion patterns in marine species, with an increase in spread rates over time. Proceedings of the Royal Society B: Biological Sciences B 277: 2693–2701. https://doi.org/10.1098/rspb.2010.0494
- Murray JW (2006) Ecology and Applications of Benthic Foraminifera. Cambridge University Press, Cambridge, 426 pp. https://doi.org/10.1017/CBO9780511535529
- Nasseh A, Texier H (2000) Comportement des métaux traces dans le bassin versant de l'Orne. Variabilité saisonnière et bilan des transferts (1994–1995). Hydroécologie Appliquée 12: 159–182. https://doi.org/10.1051/hydro:2000006
- Nomaki H, Ogawa N, Ohkouchi N, Suga H, Toyofuku T, Shimanaga M, Nakatsuka T, Kitazato H (2008) Benthic foraminifera as trophic links between phytodetritus and benthic metazoans: carbon and nitrogen isotopic evidence. Marine Ecology Progress Series 357: 153–164. https://doi.org/10.3354/meps07309
- Oliveira O (2007) The presence of the ctenophore *Mnemiopsis leidyi* in the Oslofjorden and considerations on the initial invasion pathways to the North and Baltic Seas. Aquatic Invasions 2: 185–189. https://doi.org/10.3391/ai.2007.2.3.5
- Pavard J-C, Richirt J, Courcot L, Bouchet P, Seuront L, Bouchet VMP (2021) Fast and Reliable Identification of *Ammonia* Phylotypes T1, T2 and T6 Using a Stereomicroscope: Implication for Large-Scale Ecological Surveys and Monitoring Programs. Water 13: 3563. https://doi. org/10.3390/w13243563
- Pavard J-C, Richirt J, Seuront L, Blanchet H, Fouet MPA, Humbert S, Gouillieux B, Duong G, Bouchet VMP (in press) The great shift: the non-indigenous species Ammonia confertitesta (Foraminifera, Rhizaria) outcompetes indigenous Ammonia species in the Gironde estuary (France). Estuarine, Coastal and Shelf Science. https://doi.org/10.1016/j.ecss.2023.108378
- Pawlowski J, Holzmann M (2008) Diversity and geographic distribution of benthic foraminifera: a molecular perspective. Biodiversity and Conservation 17: 317–328. https://doi.org/10.1007/ s10531-007-9253-8



- Petersen J, Riedel B, Barras C, Pays O, Guihéneuf A, Mabilleau G, Schweizer M, Meysman FJR, Jorissen FJ (2016) Improved methodology for measuring pore patterns in the benthic foraminiferal genus *Ammonia*. Marine Micropaleontology 128: 1–13. https://doi.org/10.1016/j.marmicro.2016.08.001
- Pezy J-P, Baffreau A, Raoux A, Rusig AM, Mussio I, Dauvin J-C (2021) Non-indigenous species in marine and brackish waters along the Normandy coast. BioInvasions Records 10: 755–774. https://doi.org/10.3391/bir.2021.10.4.01
- Poirier L, Berthet B, Amiard J-C, Jeantet AY, Amiard-Triquet C (2006) A suitable model for the biomonitoring of trace metal bioavailabilities in estuarine sediments: the annelid polychaete *Nereis diversicolor*. Journal of the Marine Biological Association of the United Kingdom 86: 71–82. https://doi.org/10.1017/S0025315406012872
- Raoux A, Pezy J-P, Dauvin J-C (2020) First record of the non-indigenous isopod *Ianiropsis serricaudis* Gurjanova, 1936 along the French coast of the English Channel. BioInvasions Records 9: 745–752. https://doi.org/10.3391/bir.2020.9.4.09
- Richirt J, Guihéneuf A, Mouret A, Schweizer M, Slomp CP, Jorissen FJ (2022) A historical record of benthic foraminifera in seasonally anoxic Lake Grevelingen, the Netherlands. Palaeogeography, Palaeoclimatology, Palaeoecology 599: 111057. https://doi.org/10.1016/j.palaeo.2022.111057
- Richirt J, Riedel B, Mouret A, Schweizer M, Langlet D, Seitaj D, Meysman FJR, Slomp CP, Jorissen FJ (2020) Foraminiferal community response to seasonal anoxia in Lake Grevelingen (the Netherlands). Biogeosciences 17: 1415–1435. https://doi.org/10.5194/bg-17-1415-2020
- Richirt J, Schweizer M, Bouchet VMP, Mouret A, Quinchard S, Jorissen FJ (2019) Morphological Distinction of Three Ammonia Phylotypes Occurring Along European Coasts. Journal of Foraminiferal Research 49: 76–93. https://doi.org/10.2113/gsjfr.49.1.76
- Richirt J, Schweizer M, Mouret A, Quinchard S, Saad SA, Bouchet VMP, Wade CM, Jorissen FJ (2021) Biogeographic distribution of three phylotypes (T1, T2 and T6) of *Ammonia* (foraminifera, Rhizaria) around Great Britain: new insights from combined molecular and morphological recognition. Journal of Micropalaeontology 40: 61–74. https://doi.org/10.5194/jm-40-61-2021
- Roberts DW, Roberts MDW (2016) Package 'labdsv.' Ordination and multivariate 775. Ordination and Multivariate.
- Saad SA, Wade CM (2016) Biogeographic distribution and habitat association of Ammonia genetic variants around the coastline of Great Britain. Marine Micropaleontology 124: 54–62. https://doi.org/10.1016/j.marmicro.2016.01.004
- Schönfeld J, Alve E, Geslin E, Jorissen FJ, Korsun S, Spezzaferri S (2012) The FOBIMO (FOraminiferal BIo-MOnitoring) initiative—Towards a standardised protocol for soft-bottom benthic foraminiferal monitoring studies. Marine Micropaleontology 94–95: 1–13. https://doi. org/10.1016/j.marmicro.2012.06.001
- Schultze M (1854) Ueber den Organisamus der Polythalamien (Foraminiferen). Nebst Bemerkungen über die Rhizopoden im Allgemeinen: Wilhelm Engelmann (Leipzig), 68 pp.
- Schweizer M, Polovodova I, Nikulina A, Schönfeld J (2011) Molecular identification of Ammonia and Elphidium species (Foraminifera, Rotaliida) from the Kiel Fjord (SW Baltic Sea) with rDNA sequences. Helgoland Marine Research 65: 1–10. https://doi.org/10.1007/s10152-010-0194-3
- Seuront L (2005) First record of the calanoid copepod *Acartia omorii* (Copepoda: Calanoida: Acartiidae) in the southern bight of the North Sea. Journal of Plankton Research 27: 1301–1306. https://doi.org/10.1093/plankt/fbi088
- Simkanin C, Davidson I, Falkner M, Sytsma M, Ruiz G (2009) Intra-coastal ballast water flux and the potential for secondary spread of non-native species on the US West Coast. Marine Pollution Bulletin 58: 366–374. https://doi.org/10.1016/j.marpolbul.2008.10.013
- Sousa R, Morais P, Dias E, Antunes C (2011) Biological invasions and ecosystem functioning: time to merge. Biological Invasions 13: 1055–1058. https://doi.org/10.1007/s10530-011-9947-4
- Spilmont N, Hachet A, Faasse MA, Jourde J, Luczak C, Seuront L, Rolet C (2018) First records of *Ptilohyale littoralis* (Amphipoda: Hyalidae) and *Boccardia proboscidea* (Polychaeta: Spionidae) from the coast of the English Channel: habitat use and coexistence with other species. Marine Biodiversity 48: 1109–1119. https://doi.org/10.1007/s12526-016-0557-3



- Swallow JE (2000) Intra-annual variability and patchiness in living assemblages of salt-marsh foraminifera from Mill Rythe Creek, Chichester Harbour, England. Journal of Micropalaeontology 19: 9–22. https://doi.org/10.1144/jm.19.1.9
- Toyofuku MS, Kitazato H, Tsuchiya M (2005) Phylogenetic relationships among genus *Ammonia* (Foraminifera) based on ribosomal DNA sequences, which are distributed in the vicinity of the Japanese Islands. Frontier Research on Earth Evolution 2: 1–9.
- Trentesaux A, Recourt P, Bout-Roumazeilles V, Tribovillard N (2001) Carbonate Grain-Size Distribution in Hemipelagic Sediments from a Laser Particle Sizer. Journal of Sedimentary Research 71: 858–862. https://doi.org/10.1306/2DC4096E-0E47-11D7-8643000102C1865D
- Uchio T (1962) Influence of the River Shinano on foraminifera and sediment grain size distributions. Publications of the Seto Marine Biological Laboratory 10: 363–392. https://doi.org/10.5134/175306
- Zabin C (2014) Small boats provide connectivity for nonindigenous marine species between a highly invaded international port and nearby coastal harbors. Management of Biological Invasions 5: 97–112. https://doi.org/10.3391/mbi.2014.5.2.03
- Zheng S (1978) The Quaternary foraminifera of the Dayuzhand irrigation area, Shandong Province, and a preliminary attempt at an interpretation of its depositional environment. Studia Marina Sinica 13: 16–78.

#### **Supplementary material 1**

## Raw counts of pooled replicates of *A. aberdoveyensis*, *A. confertitesta* and *A. veneta*

- Authors: Jean-Charles Pavard, Vincent M.P. Bouchet, Julien Richirt, Apolyne Courleux, Eric Armynot du Châtelet, Gwendoline Duong, Romain Abraham, Jean-Philippe Pezy, Jean-Claude Dauvin, Laurent Seuront
- Data type: table (excel file)
- Copyright notice: This dataset is made available under the Open Database License (http://opendatacommons.org/licenses/odbl/1.0/). The Open Database License (ODbL) is a license agreement intended to allow users to freely share, modify, and use this Dataset while maintaining this same freedom for others, provided that the original source and author(s) are credited. Link: https://doi.org/10.3391/ai.2023.18.3.106635.suppl1

#### **Supplementary material 2**

## Mean normalised abundances for 50cm<sup>2</sup> of *A. aberdoveyensis*, *A. confertitesta* and *A. veneta* by site and station

Authors: Jean-Charles Pavard, Vincent M.P. Bouchet, Julien Richirt, Apolyne Courleux, Eric Armynot du Châtelet, Gwendoline Duong, Romain Abraham, Jean-Philippe Pezy, Jean-Claude Dauvin, Laurent Seuront

Data type: table (excel file)

Copyright notice: This dataset is made available under the Open Database License (http://opendatacommons.org/licenses/odbl/1.0/). The Open Database License (ODbL) is a license agreement intended to allow users to freely share, modify, and use this Dataset while maintaining this same freedom for others, provided that the original source and author(s) are credited. Link: https://doi.org/10.3391/ai.2023.18.3.106635.suppl2



#### **Supplementary material 3**

Mean relative abundances for 50cm<sup>2</sup> of *A. aberdoveyensis*, *A. confertitesta* and *A. veneta* by site and station

Authors: Jean-Charles Pavard, Vincent M.P. Bouchet, Julien Richirt, Apolyne Courleux, Eric Armynot du Châtelet, Gwendoline Duong, Romain Abraham, Jean-Philippe Pezy, Jean-Claude Dauvin, Laurent Seuront

Data type: table (excel file)

Copyright notice: This dataset is made available under the Open Database License (http://opendatacommons.org/licenses/odbl/1.0/). The Open Database License (ODbL) is a license agreement intended to allow users to freely share, modify, and use this Dataset while maintaining this same freedom for others, provided that the original source and author(s) are credited.

Link: https://doi.org/10.3391/ai.2023.18.3.106635.suppl3

#### **Supplementary material 4**

Summarising table gathering occurrence of Ammonia confertitesta in Europe

Authors: Jean-Charles Pavard, Vincent M.P. Bouchet, Julien Richirt, Apolyne Courleux, Eric Armynot du Châtelet, Gwendoline Duong, Romain Abraham, Jean-Philippe Pezy, Jean-Claude Dauvin, Laurent Seuront

Data type: table (excel file)

Copyright notice: This dataset is made available under the Open Database License (http://opendatacommons.org/licenses/odbl/1.0/). The Open Database License (ODbL) is a license agreement intended to allow users to freely share, modify, and use this Dataset while maintaining this same freedom for others, provided that the original source and author(s) are credited. Link: https://doi.org/10.3391/ai.2023.18.3.106635.suppl4