

# Sedimentary coastal cliffs of Normandy: Modalities and quantification of retreat

Stéphane Costa, Olivier Maquaire, Pauline Letortu, Guillaume Thirard, Vincent Compain, Thomas Roulland, Mohand Medjkane, Robert Davidson, Kevin Graff, Candide Lissak, et al.

#### ▶ To cite this version:

Stéphane Costa, Olivier Maquaire, Pauline Letortu, Guillaume Thirard, Vincent Compain, et al.. Sedimentary coastal cliffs of Normandy: Modalities and quantification of retreat. Journal of Coastal Research, 2019, 88 (sp1), pp.46-60. 10.2112/SI88-005.1. hal-02280608

### HAL Id: hal-02280608 https://normandie-univ.hal.science/hal-02280608

Submitted on 15 Dec 2020

HAL is a multi-disciplinary open access archive for the deposit and dissemination of scientific research documents, whether they are published or not. The documents may come from teaching and research institutions in France or abroad, or from public or private research centers. L'archive ouverte pluridisciplinaire **HAL**, est destinée au dépôt et à la diffusion de documents scientifiques de niveau recherche, publiés ou non, émanant des établissements d'enseignement et de recherche français ou étrangers, des laboratoires publics ou privés.

#### Sedimentary Coastal cliffs of Normandy: modalities and quantification of retreat

Stéphane Costa\*a, Olivier Maquairea, Pauline Letortub, Guillaume Thirarda, Vincent Compaina,
Thomas Roullanda, Mohand Medjkanea, Robert Davidsona, Candide Lissaka, Kevin Graffa, Christophe
Delacourta, Timothée Dugueta, Cyril Faucharda, Raphael Antoinea.

5

1

- 6 a- Caen Normandie University, Unicaen, CNRS, LETG-Caen, 14000, Caen, France. \*Corresponding author: stephane.costa@unicaen.fr
- 8 b- University of Bretagne Occidentale, CNRS, LETG-Brest, IUEM, Rue Dumont d'Urville, 29280
- 9 Plouzané, France
- 10 c- University of Bretagne Occidentale, CNRS, LGO, IUEM, Rue Dumont d'Urville, 29280 Plouzané,
- 11 France
- 12 *d Le Havre Normandie University, CNRS LOMC, Rue Philippe Lebon, 76600 Le Havre*
- 13 e CEREMA Normandie-Centre, Rouen, France

14 15

16

17 18

19

20

21

22

23

24

25

26

27

28

29

30

31

32

33

34

35

36

37

38

39

40

41

42

43

44

#### Abstract:

The Normandy cliffs studied in this paper correspond to the north-western termination of the Paris sedimentary basin. The latter is characterized by the existence of more or less high, undulating and sometimes faulted plateaus, explaining the lithostratigraphic diversity of the outcrops, and the variety of types of cliff falls and gravitational landslides encountered. These plateaus are carved into cliffs with much faster retreat due to the outcropping of sedimentary formations (from the Jurassic to the Upper Cretaceous) favorable to weathering. Spatial and temporal variations of Norman sedimentary cliff retreat rates over multi-temporal data are examined. Data are derived from historical maps and air photographs but also from recent lasergrammetric and photogrammetric monitoring. These latter measures are on specific sites monitored at high frequency and resolution. The diachronic analysis of all these data gives retreat rates in line with the international literature, 0.2-0.3 m/yr. The spatial variations of the cliff retreat rates, at the Normandy scale, can be explained by geological structure, especially at the cliff foot, but also by the influence of cliff collapses or anthropogenic obstacles that disrupt the longshore drift (rates can be multiplied by 2). The contribution of the recent lasergrammetric and photogrammetric techniques shows along the Norman cliffs (1) the spatial distribution of the retreat or evolution rates on the cliff face. For chalk cliff of Seine Maritime, the ablation rate evaluated by TLS (Terrestrial Laser Scan) on active cliffs over a period of 7 years corroborates that established by photo-interpretation (observed over nearly 50 years), i.e. around 36 cm/year for the cap d'Ailly and almost zero for the abandoned cliffs of Dieppe; scree movements (debris falls) represent 100% of the evolution of the abandoned cliff faces while they account for 2% of the total retreat of the active cliff of cap d'Ailly. About the rhythms, multi-temporal data shows that the temporalities evolution of cliff extends from 1 to 7 decades according to the lithology. The high resolution and frequency monitoring provide also some information about the factors responsible for triggering gravitational landslides (rockfall, slide, debris fall). For the cliff characterized by landslides (Villerville et Vaches Noires), which are under the dominating influence of the rainfall and the groundwater level evolution, the study proposed a regional warning, especially in cases in which the piezometer of the site exceed a depth of 11m (Groundwater Level) and the effective rain on a 4months-period is over 250 mm. In this respect, and for chalk and limestone cliffs, the monitoring is inconclusive, because the origin of evolutions is more multifactorial.

#### **Introduction:**

- 45 Before the 1990s, the vast majority of coastal geomorphology work focused on accumulation coasts,
- 46 due to the presence of many economic challenges threatened by rapid regressive changes, or
- 47 potentially accelerated by contemporary mean sea level rise (Trenhaile, 2000; Woodroffe, 2002;
- 48 Kennedy et al., 2017). However, rocky and cliffy coasts are said to represent more than 75% of the
- world's coastline (Emery and Kuhn, 1982; Davis and Fitzgerald, 2003), and are now one of the few
- sources of sediment for beaches. It is only in the last two to three decades that studies on these
- 51 retreating coasts have increased (Kennedy et al., 2014; Kennedy et al., 2017). This is probably due to
- 52 the rising impact of their retreat on coastal activities and populations, and to the development of tools

and methods to understand the slow but abrupt dynamics of these complex rocky coastal systems (Sunamura, 1992; Paskoff, 1998; Bird, 2000; Brunsden and Lee, 2004; Young et al., 2009; Costa et al., 2004; Costa et al., 2004; Gomez-Puyol et al., 2014; Letortu et al., 2015b; Guiliano, 2015). The Norman morphostructural environment (between the Bay of Mont Saint Michel and the Tréport) is favorable to the development of retreating coasts, the evolution of which can be very important (Maquaire, 1990; Costa, 1997; Costa et al., 2004; Lissak, 2012; Elineau, 2013; Lissak et al., 2013; Letortu et al., 2015b; Maquaire et al., 2013; Medjkane et al., 2018). To the extreme west of the study area (Cotentin) appears the Armorican Massif (Fig. 1) composed of ancient sedimentary, metamorphic and volcanic soils (crossed locally by granitic intrusions). Rocky coasts are made up with these Paleozoic materials (Dugué et al., 1998) with very slow retreat. In the rest of the study area, to the north, the ancient Armorican lands are covered, sometimes in discordance, by the northwestern termination of the Paris sedimentary basin (Juignet, 1974; Lasseur, 2007; Le Cossec, 2010; Benabdellouahed et al., 2014). The latter is characterized by the existence of more or less high, undulating and sometimes faulted plateaus, explaining the lithostratigraphic diversity of the outcrops, and the variety of types of gravitational landslides encountered. Thus, in contact with the epicontinental sea that is the Eastern and Central Channel, these plateaus are carved into cliffs with a much faster retreat due to the outcropping of sedimentary formations (from the Jurassic to the Upper Cretaceous) favorable to weathering. This article has a twofold objective: first, to provide, on a historical scale and using traditional photo-interpretation methods, the values of the retreat of Norman sedimentary cliffs. In a second step, and on specific sites monitored at high frequency and resolution (SNO-Dynalit and SNO-OMIV sites, photogrammetric and lasergrammetric monitoring), the objective is to provide initial results on some of the main issues that drive the research community working on cliff coasts, namely, the spatial distribution of the retreat or evolution rates on the cliff face, the evolution rhythms, and the factors responsible for triggering gravitational landslides (rockfall, slide, debris fall).

#### 1/ Study area

53

54 55

56 57

58 59

60

61

62

63 64

65

66

67 68

69

70

71 72

73

74

75

76

77

78 79

80

81

82

83

84

85

86

87

88

89 90

91

92

93

94

95

The coastal cliffs studied in this paper exclude cliffs carved from Paleozoic rocks in the Cotentin region (from Saint Vaast la Hougue to Bay of Veys). The Norman cliffs studied therefore correspond to the north-western termination of the Paris sedimentary basin and have an average amplitude of about fifty meters, even if they can exceed 100 m in the Seine Maritime area. At the foot of the latter is a large shore platform (150 to 700 m wide), with a low slope (0.2 to 2%), sometimes covered with thin sandy veneers. In their upper part, the shore platforms are hidden by a flint gravel barrier in Seine-Maritime or resistant limestones and sands of multi-metric thickness in Calvados (Costa *et al.*, 2006). With regard to the morphostructural characteristics of the study area, we can observe (Fig. 1):

- 1- To the west of Calvados, between Grandcamp-Maisy and Saint-Côme de Fresné, lie the active cliffs of the Bessin plateau, which range in height from 10 to 75 m (section C-D, Fig. 1). These cliffs are composite in their topographical aspects and geological structures. The profiles are variable from one end to the other and in relation to the relative thicknesses between the limestones (Bajocian and Bathonian stages) and the marls of Port-en-Bessin (Bathonian stage). Three types of cliffs have been defined (Maquaire, 1990): a cliff with a soft marly pedestal topped by a limestone cornice, a cliff with a resistant pedestal in the marly limestone of the Lower Bathonian or the limestone of the Bajocian, and a simple subvertical cliff reinforced by the Bathonian limestone.
- 2- In the 'Caen Countryside', the similar system is reproduced between Saint-Aubin-sur-Mer and Lionsur-Mer with a plateau at lower altitudes. Several small areas of low active cliffs (Bathonian limestone) do not exceed 10 m in height.
- 3- Along the plateau of the 'Pays d'Auge', the cliffs carved into the Jurassic and the Lower and Upper Cretaceous are discontinuous and looser (section E-F, fig. 1). The cliffs of the 'Vaches Noires', carved into the Oxfordian stage where some limestone beds are interstratified, are called mudflow cliffs, forming a landscape of badlands and pinnacles. In Benerville-sur-Mer, at the right of Mont Canisy (110 m), and especially between Trouville-sur-Mer and Honfleur, the cliffs reappear (section E-F, fig. 1). Their foot is made of Jurassic age materials (limestone and marl) topped with Albian sand (Lower

105 Cretaceous) and Cenomanian chalk (Upper Cretaceous) suitable for deep-seated landslides (Maquaire, 1990; Lissak, 2012).

4- From Cap d'Antifer to Tréport, the cliffs are carved mainly into Upper Cretaceous chalk (from Cenomanian to Campanian stages) whose facies are more or less rich in flint beds (section A-B, fig. 1). The local tectonic deformations of the Caux plateaus also explain the outcropping of some lower Jurassic and Cretaceous strata (between Octeville-sur-Mer and Le Havre), or the conservation of sandy and clay terrains of Tertiary age (Cap d'Ailly; Bignot, 1962). The different chalk layers (Pomerol *et al.*, 1987; Mortimore *et al.*, 2004; Lasseur, 2007) show subtle variations in resistance, also found in the cliff profile (Fig. 1). Thus, between Cap d'Antifer and Le Tréport, three types of cliffs have been defined (Costa, 1997): simple vertical cliffs (main type) composed mainly of Coniacien-Santonian chalk; cliffs with resistant pedestal, with a "basal" jump corresponding to the outcrop of the Turonian stage or even the more resistant Cenomanian stage; and complex cliffs. For the latter, the Coniacien and Santonian chalk (~ 30 m) are topped by clayey and sandy loose formations (~ 40 m), forming three back cliffs (Cap d'Ailly).

Variations in resistance between the various outcrops (Juignet, 1974; Dugué, 1989; Juignet and Breton, 1992; Laignel, 1997; Dugué *et al.*, 1998; Lasseur, 2007), visible in cliff profiles, reflect various gravitational mechanisms (falls, slide, flow, etc.), but also different retreat rates and evolution rhythms. The difficulty in quantifying cliff retreat lies in the slowness of the dynamics (a time taken to prepare the rock material, often several decades before the rupture), the multiplicity and sometimes the combination of marine and sub-aerial factors responsible for the dynamics, and the punctual dimension of the evolution (spatially localized phenomenon).

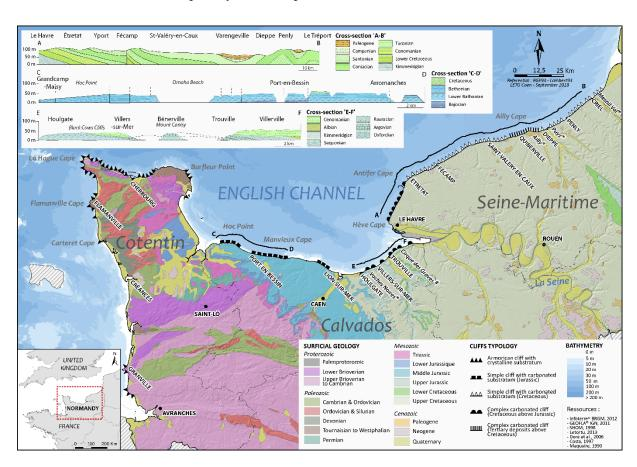


Figure 1: Simplified geological map of the Normandy (from BRGM, French geological survey) and litho-stratigraphic profiles of cliffs on the study site.

Normandy is located in the northwestern part of France, on both sides of the 50<sup>th</sup> northern parallel, along the English Channel (epicontinental sea, 86 m deep on average). The environment is macrotidal

(Table 1) with a tidal range of 8 m (south) to 10 m (north). Waves (Table 2), which impact the cliff foot during high tide, are limited but the wind sea can produce significant wave heights of up to 4 m at Dieppe (annual return period).

Location	Barfleur	Le Havre	Dieppe	Le Tréport
<b>Higher Astronomic Tide (HAT)</b> (IGN69)	3.62 m	4.18 m	5.66 m	5.78
Lower Astronomic Tide (LAT) (IGN69)	- 2.98 m	- 4.08 m	- 4.52 m	- 4.43 m
Higher level observed during storm (IGN69)	4.02 m	/	5.95 m	/

Table 1: Tide level along the Normandy coast (Shom, 2007).

Location	Cherbourg	Le Havre	Antifer	Dieppe	Penly
Annual height	4.20 m	3.5 m	4.1 m	4.3 m	3.8 m
Decennial height	5.70 m	4.6 m	5.7 m	5.7 m	4.7 m

Table 2: Significant wave (H<sup>1/3</sup>) along the Normandy coast (*in* Augris *et al.*, 2004; Cerema, in press).

Normandy has a marine west coast climate. According to data from Météo-France (1971-2000), average winter temperatures are positive but an average of 26 daily freeze/thaw cycles is recorded per year (minimal temperature can reach -15°C). Rainfall is distributed over the year (≈800 mm) although fall and winter are the wettest seasons (51 mm in August and 94 mm in November). Daily rainfall can exceed 77 mm in October.

#### 2/ Methodology, material and documents

With regard to the objectives of this paper, the diachronic approach is central. Indeed, two main techniques and documents are used (Fig. 2).

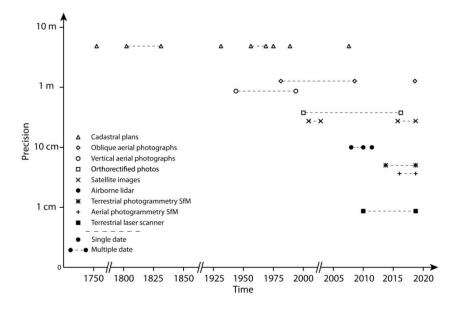


Figure 2: Techniques and documents used to study the evolution of Norman sedimentary coastal cliffs

#### 2.1/ Quantification on historical scale and for all Norman sedimentary cliffs

This quantification (several decades) was carried out by classical photo-interpretation, then for the Calvados, by comparison with ancient cartographic documents (cadastral register and "Terrier plan" of the 19th century). The main documents used are vertical aerial photographs provided by the IGN (National Geographic Institute), sometimes produced by photogrammetric method. The time interval between the two series of aerial photographs is nearly 50 years (1947-2013) for the various territories (Table 3). This diachronic approach is classic (May and Heeps, 1985; Moore, 2000; Moore and

Griggs, 2002; Lahousse and Pierre, 2002; Hénaff et al., 2002; Costa et al., 2004; Marques, 2006; Dornbusch et al., 2008; Brooks and Spencer, 2010; Moses and Robinson, 2011; Letortu, 2013; Cerema, 2015). After georeferencing and rectification of the images at from 1:10,000 to 1:20,000 scale (Costa et al., 2004; Letortu et al., 2014; Lissak et al., 2013; Maquaire et al., 2013; Vioget, 2015; Roulland et al., accepted), the digitization of the coastline was carried out (cliff top for the Seine Maritime, top and bottom for the Calvados cliffs). The margins of error of the results are not negligible (+/- 0.50 m to +/- 4 m). Associated with these aerial photographs, we benefited from airborne lidar data (RGE Alti-IGN) to provide a new layer of more accurate information (margin of error +/- 20 cm) that completes the analysis. Finally, for the cliffs of Calvados, old documents (cadastral registers) have been integrated. France has a single document, which is the cadastral map of all the municipalities. The first of these cadastral registers, called Napoleonic, was established in the 19th century by order of Napoleon I. Carried out on a very large scale (from 1/1,000 to 1/2,500), this document has been updated to this day. The principle is attractive, but these documents exclusively express the limit of taxable parcels, which alone are perfectly mapped from one document to another. Consequently, the correct setting of these plots is logical, but it does not in any way ensure, given the danger of the measurement, the exact position of a very unstable steep slope of several tens of meters. Even if the margins of error around the position of the shoreline are large, the loss of perfectly located plots of land by erosion makes it possible to replace the cliff retreat rates obtained over a few decades in a wider time period. In addition, the multiplicity of aerial images used for different dates (Table 3) also makes it possible to provide initial information on the evolution rates of the studied cliffs.

#### 2.2/ Quantification at high resolution and frequency diachronic monitoring

In order to participate in the current debate on (1) the evolution of the cliff face, for which it is preferable, for analysis, to monitor the height or basal coastline (Lim *et al.*, 2005; Lim, 2014; Young *et al.*, 2009; Dewez *et al.*, 2007; 2013; Michoud *et al.*, 2014; Letortu et al, 2015b; Rosser *et al.*, 2013) (2) the rates of evolution (3) the processes responsible for the trigger of gravitational movements, a high resolution and frequency diachronic monitoring is carried out on some sites by lasergrammetric (TLS) and photogrammetric (SfM-MVS, *Structure-from-Motion - Multi-View-Stereo*) methods, completed on two sites by several continuous or permanent GPS stations. This work was undertaken within the framework of the SNO-Dynalit, but also SNO-OMIV.

Two sites are subject to these 3D monitoring in SNO Dynalit survey. These are the cap d'Ailly-Dieppe site (Seine Maritime), which has been performed since 2010 (surveys 3 to 4 times a year), and the Vaches Noires cliff near Villers-sur-Mer site since 2014 (surveys 3 to 4 times a year). On the third site of the Villerville slow-moving landslide, the monitoring system is based on twenty-four cemented benchmarks, three permanent GNSS receivers and several hydro-meteorological observation points (Lissak *et al.*, 2014).

The first site is Cap d'Ailly-Dieppe (Fig. 3a). From October 2010 (Fig. 3d), surveys using terrestrial laser scanning were carried out to monitor erosion on three chalk cliff faces with close lithological characteristics. The active cliff of Varengeville-sur-Mer is along the cap d'Ailly (6 km from Dieppe) on either side of the Petit Ailly dry valley (250 m long, 40 m high, facing 010°N, subvertical). The abandoned cliffs of Dieppe are located on the right bank of the Arques river mouth, behind an extension of the northeastern part of the harbor, land reclaimed from the sea. Dieppe 1 W (45 m long, 35 m high, facing 310°N, subvertical) became abandoned during the nineteenth century whereas Dieppe 2 N (80 m long, 35 m high, facing 010°N, subvertical) became abandoned in the 1980s (Fig. 3a and c). The western cliff is in front of the quay for the Newhaven–Dieppe ferry crossings. The cliff lithology in cap d'Ailly is made up with Santonian chalk, covered by a bed of clay and sand of Paleogene period (due to the syncline prone to strata preservation), which are very prone to erosion (Fig. 3b). The cliff section of Dieppe is made up of Coniacian chalk covered with residual flint formation (Fig. 3c). Even if each facies within a stage can have some subtle resistance contrasts, the Coniacian chalk is close to Santonian chalk (Laignel, 2003).




Figure 3: (a) Location of the sites; (b) Main characteristics of cap d'Ailly/Varengeville-sur-Mer site; (c) Main characteristics of Dieppe sites; (d) Terrestrial Laser Scanner (TLS) acquisition.

The second site is Vaches-Noires coastal cliffs. This site is located at the north-western part of the Pays-d'Auge region between Houlgate and Villers-sur-Mer (Fig. 4), and is armed by Jurassic limestone and clayed and marly formations. Their facies evolves under the action of continental and marine subaerial processes through the accumulation of deposits resulting from rotational landslides and/or mudflows at the base of the cliff which are then undermined by the sea (Maquaire *et al.*, 2013; Medjkane *et al.*, 2018). Since September 2014, on a 200 meters coastline, cliff is monitored using 3D models created by terrestrial laser scanner (3-4 surveys / year), terrestrial "Structure from Motion" photogrammetry (7-8 surveys / year) and Unmanned Aerial Vehicle (UAV) photogrammetry (2-3 surveys / year). Nine single-frequency GPS have been installed on the site in order to continuously monitor the surface displacements (landslides and mudflows). A rain gauge and four piezometers are also installed on the site to have continuous rainfall values and oscillations of the water table.




Figure 4: Scheme of the measurement tools and equipment used for the monitoring of the "Vaches Noires" cliffs

The **SNO-OMIV** survey is focused on the **Villerville slope** site. This site is affected by a deep-seated rotational-translational complex landslide. It is monitored since the early 1980s, following the major event of 1982 (Maquaire, 1990). In order to measure the seasonal displacements affecting the landslide from upstream to downstream, 24 cemented landmarks were installed and their positions are regularly measured by GNSS. Since 2009, this equipment is completed by the installation of 3 GNSS receivers in the East part of the unstable area, which record their XYZ position every hour and provides a better knowledge of the evolution rhythms (velocity, distance, direction and thresholds) (Lissak, 2012; Lissak *et al.*, 2013). Groundwater fluctuations are observed across a network composed by a set of 20 piezometers and inclinometers, mainly distributed on the eastern two thirds of the landslide, which is known as the most active area (Maquaire, 1990; Lissak, 2012; Lissak *et al.*, 2013). Among those devices, six are continuously tracked with multiparameter sensors (temperature and depth), the others are surveyed monthly with a contact gauge to highlight seasonal trends. Lastly, various hydrometeorological parameters are registered by meteorological stations that records rainfall, temperature, solar radiation, wind speed and wind direction, nearby the unstable slopes at Villerville and on the plateau located at Saint-Gatien-des-Bois from 5 kilometres of the cliffs.

Along the **Bessin cliff**, on a local scale, four sites are surveyed by TLS and terrestrial photogrammetry SfM (4-5 times per year) since December 2017 in order to assess the rate of the retreat of the cliff base following the triggering factors. These sites are representative of the diversity of the landslide (falls, rotational and translational landslides ...) occurred in marly and limestone environments (Maquaire, 1990; Vioget, 2015). In addition, on a regional scale, the evolution of Bessin cliffs is study by comparison of oblique aerial photographs taken since 1983 (thesis of Vincent Compain in progress).

The TLS instrument used in this study is a RIEGL VZ-400 emitting a wavelength laser of 1,550 nm, which records unique echo digitization (RIEGL Laser Measurement Systems, 2014). The laser beam covers the environment with vertical scanning by an oscillating mirror and horizontal scanning by rotating the head. The point cloud is therefore centered on the position of the scanner. To have georeferenced data, the process of data acquisition requires additional equipment: target(s), a total station or a DGPS. The total station or the DGPS station is used to register the point cloud acquired in a relative coordinate system to an absolute coordinate system thanks to target(s) (RGF93/Lambert93, EPSG:2154). Data processing has 4 steps: (1) georeferencing and point cloud alignment; (2) manual point cloud filtering (vegetation, people, foreshore); (3) meshing using Delaunay triangulation and generation of a 3D Digital Elevation Model (DEM); (4) creating a DEM of Difference (DoD). Precision is the most important parameter in our monitoring, thus all the point clouds are fitted to a selected reference point cloud using best fit alignment algorithms (Cloudcompare® or 3DReshaper®). This adjustment reduces the error margin because it includes the TLS instrumental error (0.005 m at a range of 100 m, RIEGL Laser Measurement Systems, 2014) and the cloud adjustment error (fitting) only. To assess precision, fixed parts of the point cloud are compared using the usual data processing. The precision in planimetry is 0.03 m for cap d'Ailly and Dieppe 2 N, 0.02 m for Dieppe 1 W and Villers-sur-mer. The volume precision is  $\pm$  156 m3 in cap d'Ailly (surface of 5,214 m<sup>2</sup>),  $\pm$  9 m<sup>3</sup> in Dieppe 1 W (434 m<sup>2</sup>) and  $\pm$  30 m<sup>3</sup> in Dieppe 2 N (1,018 m<sup>2</sup>), and  $\pm$  3 m<sup>3</sup> in Villers-sur-Mer (111 m<sup>2</sup>) (Medjkane et al., 2018). These improved resolutions, particularly over the whole cliff face, and the higher frequency of acquisitions provide valuable information on ablation rates, spatial distribution, temporalities and the processes and factors responsible for triggering of gravitational movements.

The models obtained by SfM processing followed the method presented in Medjkane *et al.* (2018). The processing steps, carried out with Agisoft Photoscan, can be summarized as follows: (1) Image matching and orientation of cameras; (2) densification of the 3D point cloud; (3) triangulation/meshing of the point cloud; (4) texturing of the model; (5) creation of a DoD. The same targets used to georeference lasergrammetric models were used in photogrammetric models. Photographs were obtained with an advance grade camera to further improve model precision: Nikon D810 (36 million pixels, sensor size 36x24 mm) and a Sigma 35 mm fixed optics. Finally, to assess precision, the accuracy of control points on the model was compared with the precisely measured GCPs by calculating the RMSE (*Root Mean Square Error*, Eltner et al. 2016, Kaiser et al. 2014).

**3/ Results** 

#### 3.1/ Historical approach for all Norman sedimentary cliffs

The study of the Norman sedimentary cliffs shows that their retreat is decimetric, from 0.1 to 0.5 m/yr during the last decades. These values are in line with the literature (Woodroff, 2002). The spatial variations of the cliff retreat rates, at the scale of Normandy, can be explained by geological structure from which the cliffs were formed) (Fig. 5). However, the differences are not excessive while various materials, of significantly different resistance, are exposed (limestones, chalks, marls, clays). The greatest variations of retreat appear for the cliffs of Seine Maritime which are nevertheless carved in materials, *a priori* more homogeneous, Cretaceous chalks.

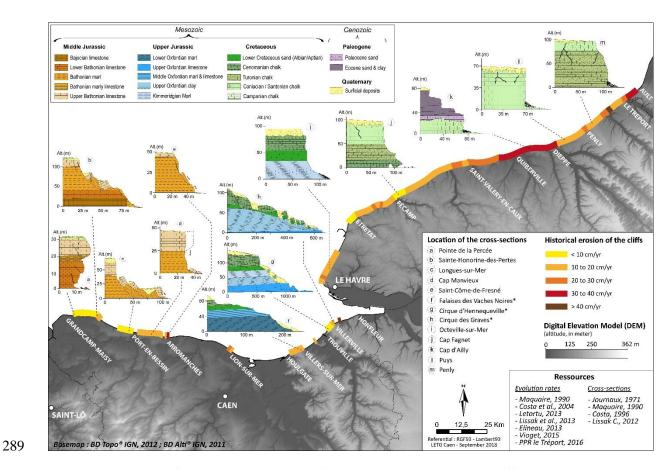


Figure 5: Synthesis of historical rates retreat of the Normandy sedimentary cliffs (in cm/year).

#### **Example of lithodependance: the chalk cliff of Seine Maritime**

Various authors have proposed cliff typologies that relate profile, resistance and disposition of rocks (Guilcher, 1954; Trenhaile, 1987; Maquaire, 1990; Costa, 1997; Woodroffe, 2002; Senfaute et al, 2009; Dornbusch et al, 2008; Kennedy et al, 2014). These classifications sometimes make it possible to deduce the effectiveness of the marine and continental processes involved (Emery and Kuhn, 1982; Kuhn and Prüfer, 2014). Behind a lithological homogeneity that is only apparent, the variability of the facies of the Seine Maritime chalk (Pomerol *et al.*, 1987; Mortimore *et al.*, 2004; Lasseur, 2007) very clearly influences the modalities and evolution rates of the Seine-Maritime cliffs. Photogrammetry analyses were carried out to quantify the retreat of chalk cliffs. The 1966 and 1995 vertical aerial photographic surveys (1:10,000) from the French National Geographic Institute have been used (Costa *et al.*, 2001; 2004). The mean retreat rate of the entire shoreline under study is approximately 6 m between 1966 and 1995, which yields a rate of 0.21 m/yr. This average rate, however, masks a very high spatial variability of cliff retreat (Fig. 6).

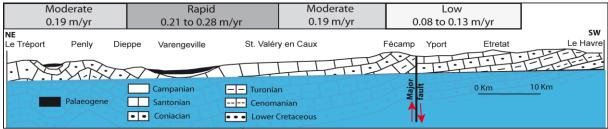


Figure 6: Relationship between chalk rates cliff retreat and lithology (from Costa et al. 2001; 2004; Letortu *et al.*, 2014).

In fact, the analysis allows three distinct areas to be distinguished: (i) an area of low retreat rate (0.8 to 0.13 m/yr) between Antifer and Fécamp; (ii) an area of moderate retreat rate (approximately 0.19

m/yr) between Fécamp and Saint-Valéry-en-Caux, and between Dieppe and Le Tréport; (iii) an area of rapid retreat (0.21 to 0.28 m/yr) between Saint-Valéry-en-Caux and Dieppe (Costa *et al.*, 2001; 2004; Letortu *et al.*, 2014).

#### 3.2/ Contributions of high resolution and frequency measurements

#### Ablation rates and spatial distribution of the cliff face evolutions

For fast retreating cliffs, the emergence of techniques such as airborne or terrestrial lidars, terrestrial or UAV photogrammetry have made it possible to better estimate cliff retreat rates by integrating a fundamental dimension, the cliff face (Lim et al, 2005; Rosser *et al.*, 2005; Young and Ashford, 2006; Costa *et al.*, 2001; 2004; Lahousse and Pierre, 2002; Dewez *et al.*, 2007; 2013; Young *et al.*, 2009; Lim *et al.*, 2010; Olsen *et al.*, 2011; Letortu *et al.*, 2015b; Michoud *et al.*, 2014; Kuhn and Prüfer, 2014; Giuliano *et al.*, 2015; Rosser *et al.*, 2013).

This work (Fig. 7), carried out approximately every 3-5 months on active and abandoned chalk cliffs (cap d'Ailly and Dieppe, respectively), but with similar lithology, shows that over the period studied (2010-2017): (1) The ablation rate evaluated by TLS on active cliffs over a period of 7 years corroborates that established by photo-interpretation (observed over nearly 50 years), i.e. around 36 cm/year for the cap d'Ailly and almost zero for the abandoned cliffs of Dieppe; (2) in 7 years, the entire front of the active cliff is affected by debris or mass movements; (3) scree movements (debris falls) represent 100% of the evolution of the abandoned cliff faces (for the moment!), while they represent 2% of the total retreat of the active cliff of cap d'Ailly. This quantification highlights the poor contribution of debris falls, and explains in a more detailed way the first assessments made on the same Norman chalk cliffs and East Sussex (Lageat *et al.*, 2006; May and Heeps, 1985); (4) Abandoned cliffs have evolved up to 36 times more slowly than active one, highlighting the importance of marine actions in the active cliff retreat (Letortu *et al.*, 2015b).

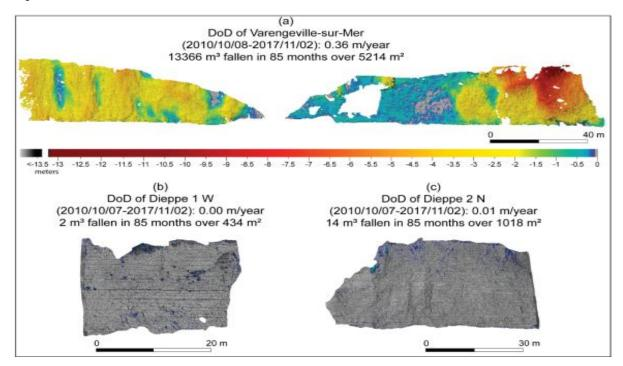


Figure 7: Erosion results of DoD over 7-years of monitoring of "cap d'Ailly/Varengeville-Dieppe" site.

For the "Vaches noires" cliffs, the TLS differential model (March 2015 and October 2017) clearly identifies erosion areas (red color) and accretion areas (blue color) (Fig. 8) at high spatial resolution. The main eroding areas are the upstream scarp, the flanks of the interfluve ridges, and the basal scarp.

Those in accumulation are visible at the outlet of the gullies and very locally at the top of the basal scarp. However, in detail, we note that the erosion and accumulation sectors follow one another spatially in the gullies, at their outlet and at the level of the basal scarp. These values reveal the seasonal activity of the cliffs of the "Vaches Noires" with a contribution of materials upstream of the cliffs and the finest elements that will then be partially cleaned and swallowed by the sea. After these observations, the high temporal frequency survey allowed to assess the different accumulated / eroded volumes according to the processes and associated morphologies (ablation zone and accumulation zone) between the different dates in order to better understand the seasonal temporality and the role and the weight of each controlled factors (sea erosion and groundwater elevation) (Thomas Roulland thesis in progress).




Figure 8: Erosion and accretion areas: TLS differential model of "Vaches noires" cliffs (March 2015 - October 2017)

#### 4/ Discussion

#### 4.1/ Rhythms of evolutions

The identification of several sectors with distinctive retreat rates raises questions about the causes of this spatial distribution of the cliff retreat rates (especially its relation to the outcropping of different chalk strata), and more, the temporalities between two cliff collapses at the same location (Evrard et Sinelle, 1980; Trenhaile, 1987; 2011; Sunamura, 1992; Prager *et al.*, 2008; Kennedy *et al.*, 2014). The knowledge of the cliffs evolution rhythms is as fundamental as that of their rates, especially in the context of the timing of the movement of properties and people threatened by the decline. As the Figure 9 shows for the chalk cliffs of Seine Maritime, the sectors with "low" and "moderate" retreat, are affected by infrequent but voluminous rockfalls (Costa 1997; Costa et al. 2003; 2004; Letortu 2013), and correspond to cliff foot cut into Turonian, Cenomanian, and even Coniacian outcrops (Antifer/Fécamp; Fécamp/Saint-Valéry-en-Caux; Dieppe/Le Tréport). By contrast, the rapidly retreating sectors, affected by frequent but less voluminous rockfalls, correspond to Santonian and Campanian outcrops (Saint-Valéry-en-Caux/Dieppe).

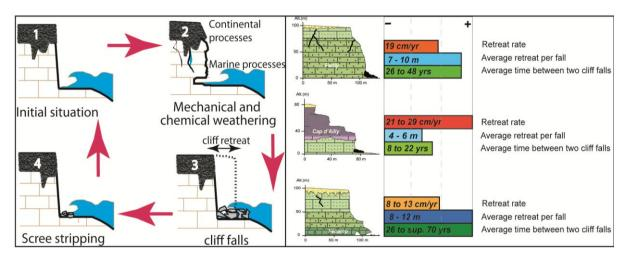


Figure 9: Cliff retreat, average retreat per fall and average time between two cliff falls for cliffs chalk of Seine Maritime.

366

367368

369

370371

372373

374

375376

377

378

379

380

381

382

383

384 385

386

387

388

389 390

391 392 Even within each of these coastal sections, important variations do exist. These sharp variations are linked with the influence of cliff collapses or anthropogenic obstacles, such as harbour arms or major groynes that disrupt the gravel transit from the south-west to the north-east. Then down current from these obstacles, the cliff retreat can be multiplied by 2 (Costa *et al.*, 2006). These observations are confirmed by the analysis of the retreat at 50 m intervals (Fig. 10).

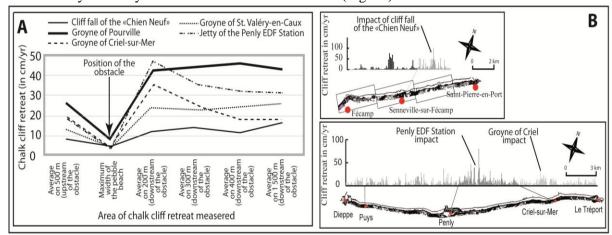


Figure 10: Impact of major cliff falls or anthropogenic obstacles on chalk cliff retreat of Seine Maritime (A), and some examples of measures at 50 m intervals (B).

For the "Vaches Noires" cliffs, by comparing old documents (terrier plan, land register map, aerial photographs, postcard photography) and more contemporary data (orthophotographs, satellite images, dGPS surveys, LIDAR survey) between 1759 and 2016 (257 years), the results show a marked decline in the main scarp estimated at - 0.39 m/year, but also an average annual decline of - 0.27 m/year between 1837 and 2016 (179 years). The secondary scarp declined more modestly by - 0.23 m/year between 1759 and 2016 (257 years), then by - 0.48 m/year over the period 1837 and 2016 (179 years). The basal scarp has a more contrasted evolution, with some sectors in erosion, others in progradation, and some sectors without significant evolution (or included in the margins of error). The erosion values are generally between - 0.02 m/year to - 0.15 m/year between the different periods. The progradation values range from + 0.02 m/year to + 0.15 m/year, often included in front of the locality "Hermitage". Comparison with the average evolution rates (in m/year) of other Normandy clay and marl cliffs (ranging from -0.15 m/year to -0.30 m/year) showed that the foot of the basal scarp suffered a slight overall decline. These studies showed that nuances needed to be made in the evaluation of shorter time step velocities due to the reactivation and progression of major landslides on the foreshore that alter the coastline. In the cliffs of the "Vaches Noires", this is visible in the area known as "l'Hermitage" where a large landslide occurred between 1837 and 1947, causing the main scarp to retreat by more than 120 m and the coastline to advance by more than 50 m (Maquaire *et al.*, 2013; Roulland *et al.*, in press).

Thus, on sectors with cliffs evolving by landslides and mudflows, nuances in the evolutions must be made according to the sectors and according to the periods considered. The evolution calculated over a long period is probably more significant when taking into account the "cycle" of evolution of the cliff. For marl cliffs of different configurations, evolution can occur within cycles of 30 to 40 years in London clays (Hutchinson, 1973), or of a hundred years in the Gault clay cliffs of Dorset (Brunsden and Jones, 1980) where the activation of summit flows depends largely on the retreat of the lower part of the cliff (Pierre, 2005). Thus, for the "Vaches Noires" cliffs, the duration of the "cycle" to be taken into account would be at least around 250 to 300 years to be able to set a long-term evolutionary trend of decline.

## 4.2/ Factors responsible for triggering gravitational landslides (rockfall, slide, debris fall) and thresholds

The cross-referencing of multi-date and multi-document data as well as that of some agents as erosion processes can provide information about the factors responsible for triggering gravitational landslides. At the **SNO-OMIV landslide of Villerville**, the link was clearly established between efficient rainfall, groundwater level and displacements of the unstable slopes (Maquaire, 1990; Lissak *et al.*, 2009; Lissak, 2012). Efficient rainfall increase the roof level of the groundwater until it exceed a threshold rain quantity, considered in the literature as the main triggering factor of worldwide landslides (Zezere, 2002; Zezere *et al.*, 2015; Guzzetti *et al.*, 2008; Peruccacci et al, 2017). The link intensity/duration has a particular impact on the overtaking of this threshold (Zezere *et al.*, 2015).

In order to highlight the relationship between rain, groundwater and displacement of the Villerville deep-seeted landslide, long-term chronicles of data should be used (Fig. 11). To this end, data from a piezometer of the national network located in Danestal (in the hinterland, on the Pays d'Auge plateau) were crossed-analysed with efficient rainfall data measured at the Météo-France weather station of Saint-Gatien-des-Bois (located 5 km backwards the landslide). Then, those chronicles were linked to the major events known which affected this great coastal landslide.

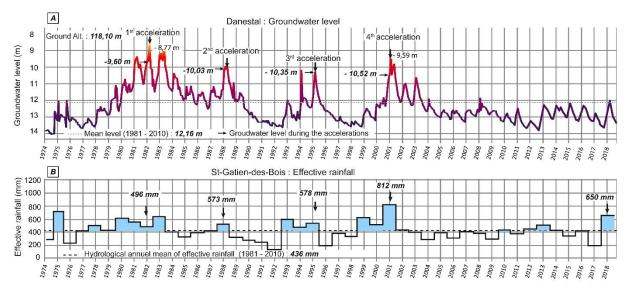


Figure 11: Evolution of the groundwater level of the Danestal well and of the effective annual rainfall of the St-Gatien-des-Bois climatic station from 1974 to 2018

This correlation analysis, initially expressed by Lissak (2012), revealed a small-scale causal relationship between the hinterland groundwater level and the four major accelerations observed on the coast (Fig. 11). From this observation, a regional warning threshold have been proposed in cases in

which the piezometer of Danestal exceed a depth of 11m/GL and the effective rain on a 4-months-period is over 250 mm (Lissak *et al.*, 2013).

For the chalk cliffs of Seine Maritime, determination of the triggering factors of rock falls is more difficult. Based on a census of 331 chalk cliff rock falls collected weekly between 2002 and 2009 from Veules-les-Roses to Le Treport the relationship between dates of cliff rock falls and external factors commonly agreed as triggering (rainfall, temperature variations, tide and wind) is studied (Fig. 12). The combination of multivariate statistical and empirical analyses indicates (Letortu et al., 2015a) that, (1) the high rainfall are an essential triggering factors and especially the most massive chalk rock falls (mostly larger than 10,000 m<sup>3</sup>) (confirmed studied of Pierre and Lahousse, 2006; Duperret et al., 2002; 2004; 2005), (2) but also the freeze/thaw cycles which are responsible for scree production phenomena (individual particles), (3) marine factors are not negligible but their influence is difficult to quantify because rock falls of small volumes may be quickly removed during a turbulent period. However, the contribution of each factor to triggering is difficult to determine because of combinations of factors (84 % of 331 cases), relays of processes and hysteresis phenomena. In view of these first results, it is still presumptuous to predict the location and time of triggering of rock falls. However, the statistical and naturalistic approaches adopted and the observations made in this study are from an original database, and constitute a real starting point for the prediction and prevention of the hazard of coastal chalk cliff rock falls.

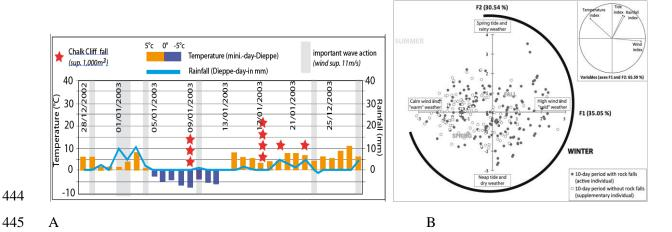


Figure 12: Example of relationship between cliff falls inventoried and external factors shows combinations and relays of processes (A), and multivariate statistical analyses (PCA) of 331 chalk cliff rock falls (Letortu *et al.*, 2015a) of Seine Maritime (B).

#### Conclusion

The retreat rates of the sedimentary cliffs of Normandy are about 20-30 cm/year. These values are in line with what is generally observed for this type of geology (Woodroff, 2002; Dunrbush *et al.*, 2008; Mooses *and* Robinson, 2011; Kennedy *et al.*, 2017). Spatial disparities are due to lithological variations (outcrop less resistant at the foot of cliffs), but also and above all to the existence of obstacles to coastal drift (structures or cliff falls) which considerably and locally increase the retreat rates. These values are also comparable to what has been observed on the English coasts for similar materials (Durnbush *et al.*, 2008) while the orientation towards swells is different. However, beyond the lithological variations there may be other factors that explain the spatial variation in retreat rates. Among these factors not exposed in this work are the width of the platform, the height of the cliff, the width of the beaches at the foot of the cliffs, the intensity of the fracturing of the rocks, the presence of more or less important groundwater...

This work also shows the interest of diachronic analysis using a multisource and multitemporal approach (comparison of historical documents of modest precision, but allowing observation over

- large areas with high frequency and high resolution data, allowing the cliff face to be studied locally).
- This work provides information on the "periodicities" of the evolution of the various cliffs that are
- essential for the temporal management of the movement of goods and people.
- 466 The high frequency and high resolution monitoring carried out as part of SNO-Dynalit and SNO-
- 467 OMIV greatly improves the knowledge of these sites. Even if the monitoring is carried out only in
- 468 fairly small areas, it allows to finely spatialize the evolutions, especially on the cliff face. It makes it
- possible to distinguish between screes and mass movements, to quantify the production of debris
- brought to the sea. However, the development of these new techniques (laser and photogrammetry) is
- 471 recent (a decade). The results therefore have a limited temporal representativeness. To be exhaustive,
- high-resolution data will have to be acquired over the entire cliff evolution periodicity ("evolution
- cycle"), which for some of them is at least two decades. Similarly, the frequency of surveys should be
- well above 3-4 per year to define the agents and processes responsible for weathering cliffs or
- 475 triggering gravity movements. It is also for these reasons that it is very difficult to estimate the impact
- of climate change and sea level rise on cliff recession rates. Moreover, the extent of anthropization on
- coastal dynamics in recent decades masks the possible influence of these global changes.
- 478 This work also shows the importance of setting up observatories for long-term monitoring such as
- 479 INSU's SNO-Dynalit and SNO-OMIV, or INEE's "workshop zones" ("Zones Ateliers" of National
- 480 Institute on Ecology and Environment studies).

#### 481 Acknowledgements

- 482 This research was supported by several projects: the project "Developing Geomorphological mapping
- 483 skills and datasets in anticipation of subsequent Susceptibility, Vulnerability, Hazard and Risk
- 484 Mapping" funded by the EUR-OPA European Major Hazards Agreement of the Council of Europe;
- 485 the ANR project "RICOCHET: multi-RIsk assessment on Coastal territory in a global CHange
- 486 context" funded by the French Research National Agency (ANR-16-CE03-0008); the project "RAiv
- Cot: flood and storm surge Risk and Hazard of coastal towns: quantitative and virtual reality approach
- 488 funded by Normandy Regional Council and by Fondation de France; the project "Teledetac:
- 489 Télédection par DronE du TrAit de Côte" funded by Normandy Regional Council; the project
- 490 "TOSCA CNES SWOT 2013 and SWOT COTEST 2018 funded by the CNES.

#### References

491

- 492 Augris, C.; Clabaut, P.; Costa, S.; Gourmelon, F., and Latteux, B., 2004. Évolution morpho-
- 493 sédimentaire du domaine littoral et marin de la Seine-Maritime. Collection « Bilan and
- 494 prospectives », Ifremer, 158p.
- Benabdellouahed, M.; Dugue, O.; Tessier, B.; Thinon, I.; Guennoc, P., and Bourdillon, C., 2014.
- Nouvelle cartographie du substratum de la baie de Seine et synthèse géologique terre-mer : apports de
- 497 nouvelles données sismiques et biostratigraphiques. Géologie de France, 1, 21-45.
- Bignot, G., 1971. Carte géologique de Dieppe (ouest), BRGM, scale 1:50,000, 1 sheet.
- Bird, E., 2000. Coastal Geomorphology. An introduction. Chichester: John Wiley, XV, 322p.
- Brooks, S.M. and Spencer, T., 2010. Temporal and spatial variations in recession rates and sediment
- release from soft rock cliffs, Suffolk coast, UK. Geomorphology, 124, 26–41.
- Brunsden, D. and Jones, D. K. C. 1980. Relative time scales and formative events in coastal landslide
- 503 systems. Zeitschrift für Geomorphologie, 4, 1-19.

- Brunsden, D., and Lee, E.M. 2004. Behaviour of coastal landslide systems: an interdisciplinary view.
- 505 Zeitschrift fur Geomorphologie, 134, 1-112.
- 506 CEREMA and Ministère de l'Écologie, du Développement Durable et de l'Énergie, 2015. *Développer*
- 507 la connaissance et l'observation du trait de côte Contribution nationale pour une gestion intégrée.
- 508 24p.
- 509 CEREMA. In press. Dynamiques et évolution du littoral. Fascicule 3 : synthèse des connaissances du
- 510 cap d'Antifer au cap de la Hague. Margny-Lès-Compiègne, Collection « Connaissances », Edition
- 511 Cerema, 700p.
- Costa, S., 1997. Dynamique littorale et risques naturels : l'impact des aménagements, des variations du
- 513 niveau marin et des modifications climatiques entre la Baie de Seine et la Baie de Somme. Paris,
- France: Paris I Panthéon Sorbonne, Thèse de doctorat en Géographie, 327 p.
- Costa, S.; Delahaye, D.; Freire-Diaz, S.; Davidson, R.; Di-Nocera, L., and Plessis, E., 2004.
- Quantification of the Normandy and Picardy chalk cliff retreat by photogrammetric analysis.
- 517 Engineering Geology, Special Publications, 20, 139-148.
- 518 Costa, S.; Freire-Diaz, S., and Di-Nocera, L., 2001. Le littoral haut normand et picard: une gestion
- 519 concertée. Annales de Géographie, 618, 117-135.
- 520 Costa, S.; Henaff, A., and Lageat, Y., 2006. The gravel beaches of North-West France and their
- 521 contribution to the dynamic of the coastal cliff-shore platform system. Zeitschrift für Geomorphology.
- 522 Suppl.-Vol., 144, 199-194.
- Costa, S.; Lageat, Y.; Henaff, A.; Delahaye, D., and Plessis, E. 2003., Origine de la variabilité spatiale
- du recul des falaises crayeuses du nord-ouest du Bassin de Paris. L'exemple du littoral haut normand
- 525 (France). *Hommes et Terres du Nord*, 2003(1), 22-31.
- Davis, R.A. Jr, and Fitzgerald, D.M., 2003. *Beaches and Coasts*, Oxford: Blackwell Publishing, 419p.
- 527 Dewez, T. J. B.; Rohmer, J.; and Closset, L., 2007. Laser survey and mechanical modeling of chalky
- sea cliff collapse in Normandy, France. *In:* Mc Innes, R., Jakeways, J., Fairbanks, H. and Mathie, E.
- 529 (Eds.), Proceedings of Landslides and Climate Change, Challenges and Solutions (Isle of Wight,
- 530 England), pp. 281-288.
- Dewez, T. J. B.; Rohmer, J.; Regard, V., and Cnudde, C., 2013. Probabilistic coastal cliff collapse
- 532 hazard from repeated terrestrial laser surveys: case study from Mesnil Val (Normandy, northern
- France). In: Conley, D.; Masselink, G.; Russel, P., and O'Hare, T. (Eds), Proceedings 12th
- 534 International Coastal Symposium (Plymouth, England). Journal of Coastal Research, Special Issue
- 535 No. 65, pp. 702-707.
- 536 Dornbusch, U.; Robinson, D.A.; Moses, C.A., and Williams, R.B.G., 2008. Temporal and spatial
- variations of chalk cliff retreat in East Sussex, 1873 to 2001. Marine Geology, (249), 271–282.
- 538 Dugué, O., 1989. Géodynamique d'une bordure de massifs anciens. La bordure occidentale du bassin
- 539 anglo-péruvien au Callovo-Oxfordien. Pulsations épirogéniques et cycles eustatiques. Caen, France:
- 540 Université de Caen, Thèse de doctorat.
- 541 Dugué, O.; Fily, G., and Rioult, M., 1998. Le Jurassique des Côtes du Calvados. Biostratigraphie,
- 542 sédimentologie, paléoécologie, paléogéographie et stratigraphie séquentielle. Le Havre, France:
- 543 Bulletin trimestriel société géologique Normandie et Amis Muséum du Havre, 85(2), 132p.
- Duperret, A.; Genter, A.; Martinez, A., and Mortimore, R. N., 2004. Coastal chalk cliff instability in
- NW France: role of lithology, fracture pattern and rainfall. *In*: Mortimore, R.N., and Duperret, A.

- 546 (eds.), Coastal Chalk Cliff Instability, London, Geological Society, Engineering Geology Special
- 547 Publication, 20, pp. 33-55.
- 548 Duperret, A.; Genter, A.; Mortimore, R. N.; Delacourt, B., and De Pomerai, M. R., 2002. Coastal rock
- 549 cliff erosion by collapse at Puys, France: The role of impervious marl seams within chalk of NW
- Europe. *Journal of Coastal Research*, (18), 52-61.
- Duperret, A.; Taibi, S.; Mortimore, R. N., and Daigneault, M., 2005. Effect of groundwater and sea
- 552 weathering cycles on the strength of chalk rock from unstable coastal cliffs of NW France.
- 553 Engineering Geology, (78), 321-343.
- 554 Elineau, S., 2013. Le risque naturel côtier sur la communauté d'agglomération du Havre (Haute-
- Normandie): Une évaluation des aléas. Le Havre, France: Université du Havre, Thèse de doctorat.
- Eltner, A.; Kaiser, A.; Castillo, C.; Rock, G.; Neugirg, F. and Abellán, A. (2016). Image-based surface
- reconstruction in geomorphometry merits, limits and developments. Earth Surface Dynamics, (4),
- 558 359-389.
- Emery, K.O., and Kuhn, G.G., 1982. Sea cliffs: their processes, profiles, and classification. *Geol. Soc.*
- 560 Am. Bull., 93, 644–654.
- Evrard, H., and Sinelle, C., 1980. Stabilité des falaises du Pays de Caux. Le Petit-Quevilly, France:
- Centre d'étude technique de l'Equipement, Laboratoire Régional des Ponts et Chaussées, 88p.
- 563 Genter, A.; Duperret, A.; Martinez, A.; Mortimore, R.N., and Vila, J.-L., 2004. Multiscale fracture
- analysis along the French chalk coastline for investigating erosion by cliff collapse. *In*: Mortimore,
- 865 R.N., and Duperret, A. (eds.), Coastal Chalk Cliff Instability, London, Geological Society,
- 566 Engineering Geology Special Publication, 20, pp. 57–74.
- 567 Giuliano, J., 2015. Erosion des falaises de la région Provence-Alpes-Côte d'Azur : évolution et origine
- de la morphologie côtière en Méditerranée : télédétection, géochronologie, géomorphologie. Nice,
- France: Université de Nice, Thèse de doctorat, 443p.
- 570 Gómez-Pujol, L.; Pérez-Alberti, A.; Blanco-Chao, R.; Costa, S.; Neves, M., and Río, L.D., 2014. The
- 571 rock coast of continental Europe in the Atlantic. In: Kennedy, D.M.; Stephenson, W.J., and Naylor,
- 572 L.A. (eds.), Rock Coast Geomorphology: A Global Synthesis, London, Geological Society, Book, 40,
- 573 pp. 77–88.
- Guilcher, A., 1964. Coastal and Submarine Morphology. London: Methuen and Co, 274 pp.
- Guzzetti, F.; Peruccacci, S.; Rossi, M., and Stark. C.P., 2008. The rainfall intensity-duration control of
- 576 shallow landslides and debris flows: an update. Landslides, 5(1), 3-17.
- 577 https://doi.org/10.1007/s10346-007-0112-1.
- 578 Hénaff, A.; Lageat, Y.; Costa, S., and Plessis, E., 2002. Le recul des falaises crayeuses du Pays de
- 579 Caux: détermination des processus d'érosion et quantification des rythmes d'évolution/Retreat of
- 580 chalk cliffs in the Pays de Caux: processes and rates. Géomorphologie Relief Process. Environ. 8,
- 581 107–118.
- Hutchinson, J.N., 1973. The response of London Clay cliffs to different rates of toe erosion. *Geologica*
- 583 *Applicata e Idrogeologica*, 8, 221 239.
- Juignet, P., and Breton, G., 1992. Mid-Cretaceous sequence stratigraphy and sedimentary cyclicity in
- the western Paris Basin. *Paleogeography*, *Paleoclimatology*, *Paleoecology*, 91, 197-218.

- Juignet, P., 1974. La transgression crétacée sur la bordure orientale du Massif armoricain. Caen,
- 587 France: Université de Caen, Thèse de doctorat.
- Kaiser, A.; Neugirg, F.; Rock, G., Müller, C., Haas, F.; Ries, J., and Schmidt, J., 2014. Small-scale
- surface reconstruction and volume calculation of soil erosion in complex moroccan gully morphology
- using Structure-from-Motion. *Remote Sensing*, 6, 7050-7080.
- Kennedy, D.M.; Coombes, M.A., and Mottershead, D.N., 2017. The temporal and spatial scales of
- rocky coast geomorphology: a commentary. Earth Surf. Process. Landf. 42, 1597–1600.
- Kennedy, D.M.; Stephenson, W.J., and Naylor, L.A., 2014. Rock coast geomorphology: A global
- 594 synthesis, Kennedy, D.M.; Stephenson, W.J., and Naylor, L.A., (eds.). London: Geological Society,
- 595 292p.
- Kuhn, D., and Prüfer, S., 2014. Coastal cliff monitoring and analysis of mass wasting processes with
- 597 the application of terrestrial laser scanning: A case study of Rügen, Germany. Geomorphology, 213,
- 598 153–165.
- 599 Lageat, Y.; Hénaff, A., and Costa, S., 2006. The retreat of the chalk cliffs of the Pays de Caux
- 600 (France): erosion processes and patterns. Zeitschrift für Geomorphologie, N. F. Suppl. 144, 183–197.
- Lahousse, P., and Pierre, G., 2002. The retreat of chalk cliffs at Cape Blanc-Nez (France): Autopsy of
- an erosion crisis. *Jour. Coastal Res.*, 19, 431–440.
- Laignel, B., 1997. Les altérites à silex de l'ouest du Bassin de Paris: caractérisation lithologique,
- genèse et utilisation potentielle comme granulats. Rouen, France: PhD Thesis.
- Laignel, B., 2003. Caractérisation et dynamique érosive de systèmes géomorphologiques continentaux
- 606 sur substrat crayeux. Exemple de l'Ouest du Bassin de Paris dans le contexte nord-ouest européen.
- 607 HDR, Université de Rouen. 138p.
- 608 Lasseur, E., 2007. La Craie du Bassin de Paris (Cénomanien-Campanien, Crétacé supérieur).
- 609 Sédimentologie de faciès, stratigraphie séquentielle et géométrie 3D. Rennes, France: Université
- Rennes 1, Thèse de doctorat.
- 611 Le Cossec, J., 2010. La déformation gravitaire des côtes à falaises sédimentaires : modélisation
- on numériques et expérimentales du secteur côtier Le Havre-Antifer (Haute-Normandie). Le Havre,
- France: Université du Havre, Thèse de doctorat.
- 614 Letortu, P., 2013. Le recul des falaises crayeuses haut-normandes et les inondations par la mer en
- Manche centrale et orientale : de la quantification de l'aléa à la caractérisation des risques induits.
- 616 Caen, France: Université de Caen, Thèse de doctorat.
- 617 Letortu, P.; Costa, S.; Bensaid, A.; Cador, J.-M., and Quénol, H., 2014. Vitesses et modalités de recul
- des falaises crayeuses de Haute-Normandie (France): méthodologie et variabilité du recul.
- 619 Géomorphologie, Relief, Processus and Environnement, 20, 133–144.
- 620 https://doi.org/10.4000/geomorphologie.10872
- 621 Letortu, P.; Costa, S.; Cador, J.-M.; Coinaud, C., and Cantat, O., 2015a. Statistical and empirical
- analyses of the triggers of coastal chalk cliff failure. Earth Surf. Process. Landf., 40, 1371–1386.
- 623 Letortu, P.; Costa, S.; Maquaire, O.; Delacourt, C.; Augereau, E.; Davidson, R.; Suanez, S., and
- Nabucet, J., 2015b. Retreat rates, modalities and agents responsible for erosion along the coastal chalk
- 625 cliffs of Upper Normandy: The contribution of terrestrial laser scanning. *Geomorphology*, 245, 3–14.

- 626 Lim, M., 2014. The rock coast of the British Isles: cliffs. In: Kennedy, D.M.; Stephenson, W.J., and
- Naylor, L.A. (eds.), Rock Coast Geomorphology: A Global Synthesis, London, Geological Society,
- 628 *Book*, 40, pp. 19–38.
- 629 Lim, M.; Petley, D. N.; Rosser, N. J.; Allison, R. J.; Long, A. J., and Pybus, D., 2005. Combined
- 630 digital photogrammetry and time-of-flight laser scanning for monitoring cliff evolution. The
- 631 *Photogrammetric Record*, 20(110), 109-129.
- 632 Lim, M.; Rosser, N.J.; Allison, R.J., and Petley, D.N., 2010. Erosional processes in the hard rock
- 633 coastal cliffs at Staithes, North Yorkshire. *Geomorphology*, 114, 12–21.
- 634 Lissak, C., 2012. Les glissements de terrain des versants côtiers du pays d'Auge (Calvados):
- 635 morphologie, fonctionnement et gestion du risque. Caen, France: Université de Caen, Thèse de
- doctorat de Géographie.
- 637 Lissak, C.; Maquaire, O., and Malet, J.-P., 2009. Role of hydrological process in landslide occurrence:
- Villerville-Cricqueboeuf landslides (Normandy coast, France). In: Malet, J.-P.; Remaître, A., and
- Boogard, T.A., (eds.), Proceedings of the International Conference on Landslide Processes: from
- 640 geomorphologic mapping to dynamic modelling. Strasbourg, CERG Editions, pp.175-180.
- 641 Lissak, C.; Maquaire, O.; Malet, J.-P., and Davidson, R., 2014. Piezometric thresholds for triggering
- landslides along the Normandy coast, France. *Géomorphologie*, 2, 145-158.
- 643 Lissak, C.; Puissant, A.; Maquaire, O., and Malet, J.-P., 2013. Analyse spatio-temporelle de
- 644 glissements de terrain littoraux par l'exploitation de données géospatiales multi-sources. Revue
- 645 internationale de géomatique, 2, 199-225.
- Maquaire, O., 1990. Les mouvements de terrain de la côte du Calvados Recherche et prévention.
- 647 Document du BRGM, No. 197.
- Maquaire, O.; Afchain, P.; Launay, A.; Costa, S.; Lissak, C.; Fressard, M.; Letortu, P.; Davidson, R.
- and Thiery, Y. 2013. Evolution à long terme des falaises des 'Vaches Noires' et occurrence des
- 650 glissements (Calvados, Basse-Normandie, France). In: Recueil des actes des Journées 'Aléas
- 651 *Gravitaire'*, Grenoble, 17-18 septembre.
- 652 Marques, F.M.S.F, 2006. Rates, patterns and timing of cliff retreat. A case study on the west of
- Portugal. Zeitschrift für Geomorphologie, Supplementbande No 144, 231-257.
- 654 May, V.J., and Heeps, C., 1985. The nature and rates of change on chalk coastlines. Zeitschrift für
- 655 *Geomorphologie*, 57, 81–94.
- 656 Medikane, M.; Maquaire, O.; Costa, S.; Roulland, Th.; Letortu, P.; Fauchard, C.; Antoine, R., and
- Davidson, R., 2018. High resolution monitoring of complex coastal morphology changes: cross-
- 658 efficiency of SfM and TLS-based survey (Vaches-Noires cliffs, Normandy, France). Landslides, 15,
- 659 1097-1108.
- Michoud, C.; Carrea, D.; Costa, S.; Derron, M-H.; Jaboyedoff, M.; Delacourt, C.; Maquaire, O.;
- Letortu, P., and Davidson, R., 2014. Landslides Detection and Monitoring Capability of Boat-based
- 662 Mobile Laser Scanning along Dieppe Coastal Cliffs, Normandy. Landslides journal. DOI
- 663 10.1007/s10346-014-0542-5
- Moore, L.J., 2000. Shoreline mapping techniques. *Journal of Coastal Research*, 16(1), 111-124.
- Moore, L.J., and Griggs, G.B., 2002. Long-term cliff retreat and erosion hotspots along the central
- shores of the Monterey Bay National Marine Sanctuary. *Marine Geology*, 181, 265-283.

- Mortimore, R.N.; Lawrence, J.; Pope, D.; Duperret, A., and Genter, A., 2004. Coastal cliff geohazards
- 668 in weak rock: the UK Chalk cliffs of Sussex. In: Mortimore, R.N., and Duperret, A. (eds.), Coastal
- 669 Chalk Cliff Instability, London, Geological Society, Engineering Geology Special Publication, 20, pp.
- 670 3-31.
- Moses, C.A., and Robinson, D., 2011. Chalk coast dynamics: Implications for understanding rock
- 672 coast evolution. Earth-Science Reviews, 109, 63–73.
- Olsen, M.J.; Johnstone, E.; Kuester, F.; Driscoll, N., and Ashford, S.A., 2011. New automated Point-
- 674 Cloud Alignement for Ground-Based Ligth Detection and Ranging Data of Long Coastal Sections.
- 675 *Journal of Surveying Engineering*, 137(1), 14-25.
- Paskoff, R., 1998. Les littoraux : impact des aménagements sur leur évolution. Paris: Masson, 184p.
- Peruccacci, S.; Brunetti, M.T.; Gariano, S.L.; Melillo, M.; Rossi, M., and Guzzetti, F., 2017. Rainfall
- 678 Thresholds for Possible Landslide Occurrence in Italy. Geomorphology, 290, 39-57.
- 679 https://doi.org/10.1016/j.geomorph.2017.03.031.
- Pierre, G., and Lahousse, P., 2006. The role of groundwater in cliff instability: an example at Cape
- Blanc-Nez (Pas-de-Calais, France). Earth Surface Processes Landforms, 31, 31–45.
- Pomerol, B.; Bailey, H. W.; Monciardini, C., and Mortimore, R.N., 1987. Lithostratigraphy and
- biostratigraphy of the Lewes and Seaford chalks: a link across the Anglo-Paris basin at the Turonian-
- 684 Senonian boundary. *Cretaceous Research*, 8, 289-304.
- Prager, C.; Zangerl, C.; Patzelt, G., and Brandner, R., 2008. Age distribution of fossil landslides in the
- Tyrol (Austria) and its surrounding areas. *Natural Hazards and Earth System Sciences*, 8, 377-407.
- 687 RIEGL Laser Measurement Systems, 2014. Datasheet VZ-400 (RIEGL Laser Measurement Systems
- 688 GmbH). Austria
- Rosser, N.J.; Brain, M.J.; Petley, D.N.; Lim, M., and Norman, E.C., 2013. Coastline retreat via
- 690 progressive failure of rocky coastal cliffs. *Geology*, 41, 939-942.
- Rosser, N.J.; Petley, D.N.; Lim, M.; Dunning, S.A., and Allison, R.J., 2005. Terrestrial laser scanning
- 692 for monitoring the process of hard rock coastal cliff erosion. Quarterly Journal of Engineering
- 693 Geology and Hydrgeology, 38, 363-375.
- 694 Roulland, Th.; Maquaire, O.; Costa, S.; Compain, V.; Davidson, R., and Medjkane, M. Accepted.
- Dynamique des falaises des Vaches Noires : analyse diachronique historique et récente à l'aide de
- documents multi-sources (Normandie, France). Géomorphologie, Relief, Processus, Environnement.
- 697 Senfaute, G.; Duperret, A., and Lawrence, J. A., 2009. Micro-seismic precursory cracks prior to rock-
- fall on coastal chalk cliffs: a case study at Mesnil-Val, Normandie, NW France. Natural Hazards and
- 699 *Earth System Sciences*, 9, 1625-1641.
- Sunamura, T., 1992. Geomorphology of Rocky Coasts. Chichester: Wiley.
- Thenhaile, A.S., 1987. The geomorphology of Rock Coasts, Oxford Research Studies in Geography.
- 702 Oxford: Clarendon Press-Oxford, 384p.
- 703 Trenhaile, A.S., 2011. Cliffs and Rock Coasts. *In*: Flemming, B.W. and Hansom, J.D. (eds.), *Treatise*
- on Estuarine and Coastal Science. Amsterdam: Elsevier, vol. 3, pp.171-192.
- 705 Trenhaile, A.S., 2000. Modeling the development of wave-cut shore platforms. Marine Geology, 166,
- 706 163-178.

- Vioget, A., 2015. Analyse de l'évolution morpho-structurale des falaises littorales du Bessin, Basse-
- 708 Normandie, France. Lausanne, Suisse: Université de Lausanne, Institut des Sciences de la Terre,
- 709 Mémoire de master, 100p. et annexes.
- Woodroffe, C.D., 2002. Coasts: Form, process and evolution. Cambridge: University of Cambridge
- 711 Press, 625p.
- Young, A.P.; Guza, R.T.; Flick, R.E.; O'Reilly, W.C., and Gutierrez, R., 2009. Rain, waves, and short-
- term evolution of composite seacliffs in southern California. *Marine Geology*, 267, 1–7.
- Young, A.P., and Ashford, S.A., 2006. Application of airborne LIDAR for seacliff volumetric change
- and beach sediment contributions. *Journal of Coastal Research*, 22, 307-318.
- 716 Zêzere, J.L. 2002. Landslide susceptibility assessment considering landslide typology. A case study in
- 717 the area north of Lisbon (Portugal). *Natural Hazards and Earth System Science*, 2 (1/2), 73–82.
- 718 Zêzere, J.L.; Vaz, T.; Pereira, S.; Oliveira, S.C.; Marques, R., and Garcia., R.A.C., 2015. Rainfall
- 719 Thresholds for Landslide Activity in Portugal: A State of the Art. Environmental Earth Sciences,
- 720 73(6), 2917- 2936. https://doi.org/10.1007/s12665-014-3672-0.

722 Websites:

721

- 723 SNO-DYNALIT, French national observatory for coastal dynamics from National Institute of science
- of the Universe, 2018. <a href="https://www.dynalit.fr/">https://www.dynalit.fr/</a>
- SNO-OMIV, Multidisciplinary Observatory of Versant Instabilities, 2018. <a href="https://omiv.osug.fr/">https://omiv.osug.fr/</a>
- 726 INEE "Zones Ateliers", French National Institute on Ecology and Environment Studies, 2018.
- 727 <a href="http://www.za-inee.org">http://www.za-inee.org</a>

729

728

730

731